

TIMBER NOTICE OF SALE

SALE NAME: GHOST TOWN SORT 5 AGREEMENT NO: 30-106333

AUCTION: June 25, 2024 starting at 10:00 a.m. COUNTY: Cowlitz

Pacific Cascade Region Office, Castle Rock, WA

SALE LOCATION: Sale located approximately 10 miles east of Toutle, WA

PRODUCTS SOLD

AND SALE AREA: All delivered logs, except leave trees marked with blue paint, trees bound with yellow

"Leave Tree Area" tags, all down timber greater than 60 inches diameter, bound by the

following:

Unit 1, white "Timber Sale Boundary" tags with pink flagging and the 2418A-1 road;

Unit 2, white "Timber Sale Boundary" tags with pink flagging, the 2418A-1, 2418A-2

roads and property line with carsonite posts;

Unit 3, white "Timber Sale Boundary" tags with pink flagging, the 2418-2 road and

property line with reprod;

Unit 4, white "Timber Sale Boundary" tags with pink flagging, 2418 road, 2418B road

and property line with carsonite posts and pink flagging;

Unit 5, white "Timber Sale Boundary" tags with pink flagging and property line with

white carsonite posts and pink flagging;

Unit 6, white "Timber Sale Boundary" tags with pink flagging and property line with

white carsonite posts and pink flagging;

ROW 2410C-1, pink flagging;

ROW 2418A1-A, orange "Right of Way" tags and pink flagging; meeting the specifications described below; on parts of Sections 16, and 17 all in Township 10 North,

Range 2 East W.M., containing 237 acres, more or less.

MINIMUM BID AND ESTIMATED LOG VOLUMES:

Agreement #	Sort #	Species and Sort Specifications	Average Log Length	Estim Volun		Tons Per MBF	Per Delivered Prices		Total Appraised Value	Bid Deposit
				Mbf	Tons		\$/mbf	\$/Ton		
106333	5	WW 5"+	N/A	1143	8001	7		\$45.00	\$360,045.00	\$36,004.50

Totals: 1143 8001 \$360,045.00

CERTIFICATION: This sale is certified under the Sustainable Forestry Initiative® program Standard (cert

no: BVC-SFIFM-018227)

BID METHOD: Sealed Bids UNIT OF MEASURE: Tonnage Scale

EXPIRATION DATE: December 15, 2024 **ALLOCATION:** Export Restricted

Page 1 of 3 6/13/2024



TIMBER NOTICE OF SALE

PAYMENT

SECURITY: To be determined by the State as described in Clause P-045.2 of the Purchaser's Contract.

BIDDING

PROCEDURES: A separate sealed bid and envelope must be submitted for each log sort. Prospective

Purchasers may bid on any or all log sorts. On the day of sale the Purchaser must bring their bid deposit up to 10% of their total bid price. Complete bidding procedures and auction information may be obtained from the Pacific Cascade Region Office in Castle

Rock WA. Phone number (360)577-2025.

TIMBER EXCISE

TAX: Purchaser must pay the forest excise taxes associated with the log sorts delivered to them.

The tax rate for this sale is 4.2 %. Taxable Stumpage = Total Delivered Value – (Harvest Cost + Estimated Haul Cost + ARRF). For more information contact the Department of

Revenue, Forest Tax Section at 1-800-548-8829.

Use the following rates for estimating taxable stumpage:

Harvest Cost = \$16.45 per Ton for sort 5.

Hauling Services Payment Rate per Ton = (Base Rate + Mileage Rate) x (2.00)

Base Rate = \$2.35 per ton

Mileage Rate = $((\$0.16 \times C \text{ miles}) + (\$0.11 \times A \text{ miles})) \times \text{Fuel Index Factor}$

ARRF = \$26.00 per MBF for sort 5.

Note: To calculate ARRF rates per ton use the tons\mbf conversion factor in the table

above.

Long-haul surcharge: An additional haul payment of \$25/mbf net scale for mbf scale sorts or \$4.60/ton for tonnage sorts will be added for delivery destinations in excess of

250 total one-way miles (A miles plus C miles).

CONFIRMATION: Each sort is subject to confirmation following auction. Sorts will not be confirmed until

at least 10 days after auction. Final contract award is contingent upon the State's haul cost analysis. Actual haul route may vary and is subject to change at the State's

discretion.

SPECIAL REMARKS: The successful Purchaser(s) will be required to purchase logs from the sale area upon

delivery to their location specified in the bid submitted. Logs will be delivered to the Purchaser's delivery location by the State's contract harvester. Purchaser is responsible for weighing and scaling costs. All tonnage loads will be weighed and all mbf loads will be scaled at State approved locations. The State reserves the right to determine where

logs are authorized to be scaled and weighed.

In Unit 5 and Unit 6 all harvest operations must be completed by 8/31/2024.

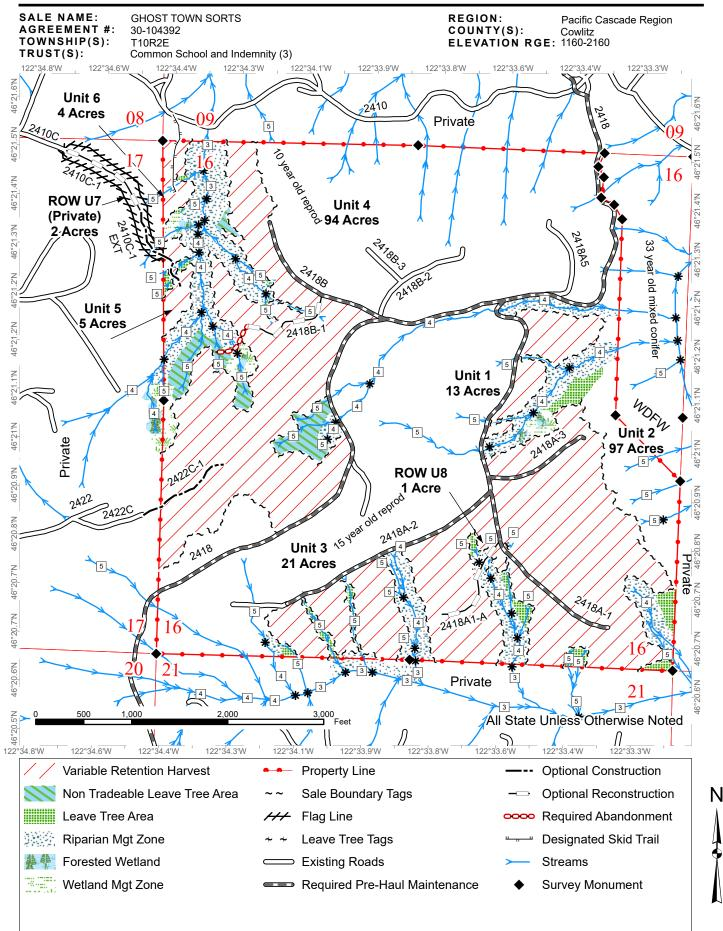
Page 2 of 3 6/13/2024



TIMBER NOTICE OF SALE

For more information regarding this log sort sale visit our web site: http://www.dnr.wa.gov/programs-and-services/product-sales-and-leasing/timber-sales/timber-auction-packets. If you have questions call Josh Watten at the Pacific Cascade Region Office at (360)577-2025 or Steve Teitzel at the Product Sales and Leasing Division Office in Olympia at (360)902-1741.

Page 3 of 3 6/13/2024



Prepared By: jhey490

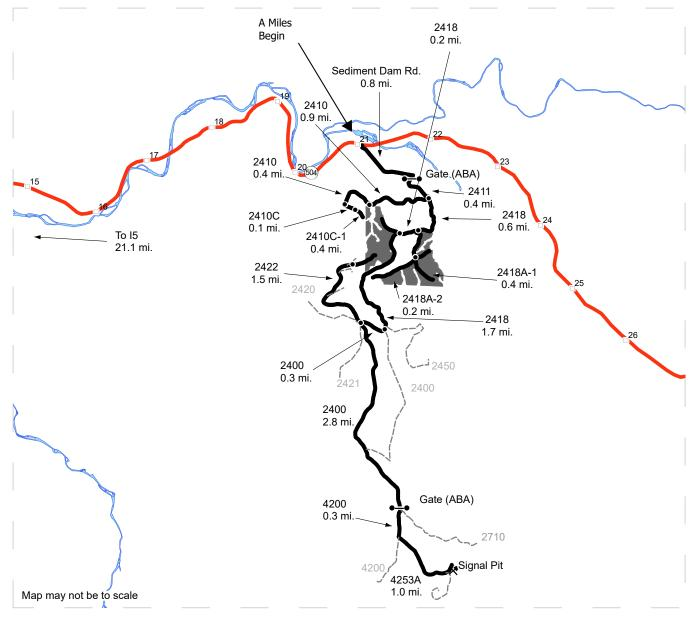
SALE NAME: GHOST TOWN SORTS

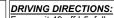
AGREEMENT#: None TOWNSHIP(S): T10R2E

TRUST(S): Common School and Indemnity (3)

REGION: Pacific Cascade Region

COUNTY(S): Cowlitz ELEVATION RGE: 1160-2160





From exit 49 off I-5, follow SR 504 east for 21.1 miles. Turn right onto Sediment Dam Rd., after 0.8 miles turn right onto the 2411 road and go through the gate (ABA). Continue on the 2411 for 0.4 miles to the 2411, 2410, and 2418 Junction.

Unit 1: From the Junction continue on the 2418 for 0.6 miles and turn left onto the 2418A-1. The unit twill be on the left.

Unit 2: Continue on the 2418A-1 for 0.6 miles. The unit will be on the left.

Unit 3: From Unit 1 continue on the 2418A-1 for 0.4 miles and turn right onto the 2418A-2. Follow for 0.2, Unit 3 will be on the left.

Unit 4: From the 2418/2418A-1 Junction continue on the 2418 for 0.2 miles, Unit 4 will be on the right.

Unit 5: From Unit 6 continue on the 2410 for 0.4 miles and turn left onto the 2410C. After 0.4 miles the reconstruction and new construction of the road will start, walk the centerline to access Unit 5.

Unit 6: From the 2410/2411/2418 Junction turn right onto the 2410 and follow for 0.9 miles. A skid trail accessing Unit 6 will be flagged in orange fagging on the left.

Signal Pit: From Unit 4 continue on the 2418 for 1.7 miles to the 2400 junction. Turn right on the 2400 and continue for 0.3 miles to the 2400, 2421, and 2422 junction. Turn left to stay on the 2400 and follow for 2.8 miles to the gate. At the gate (ABA) continue straight onto the 4200. After 0.3 miles. turn left onto the 4253A and follow for 1 mile into the Signal Pit.

Gate

Rock Pit

Timber Sale Unit

View Only Route

Milepost Markers

Distance Indicator

Haul Route

STATE OF WASHINGTON DEPARTMENT OF NATURAL RESOURCES

LOG SALE AND PURCHASE CONTRACT

AGREEMENT NO. 30-0106333

SALE NAME: GHOST TOWN SORT 5

THE STATE OF WASHINGTON DEPARTMENT OF NATURAL RESOURCES, HEREINAFTER ACTING SOLELY, IN ITS PROPRIETARY CAPACITY, STATE, AND PURCHASER, AGREE AS FOLLOWS:

Section G: General Terms

G-001.2 Definitions

The following definitions apply throughout this contract;

Contract Administrator: Region Manager's designee responsible for assuring that the contractual obligations of the Purchaser and Contractor are met.

Contractor: State-selected harvester responsible to perform all duties as required by the Harvesting Services Contract, including but not limited to timber harvesting, road construction, debris removal and piling, hauling and delivery of forest products for weighing and/or scaling, to the Purchasers of the timber sales Sorts.

Delivery: Occurs when logs or forest products meeting the sorting specifications arrive at the Purchasers destination, as described in the contract.

Forest Product: Any material derived from the forest for commercial use.

Harvesting: A general term, referring to the Contractor's various obligations under the Harvesting Services Contract.

6/13/2024 1 of 16 Agreement No. 30-0106333

Harvesting Services Contract: Contract between the Contractor and the State, which sets forth the procedures and obligations of the Contractor for completing the harvesting of timber, and the delivery of various log sorts to the State's purchasers, and the payment obligations of the State, The Harvesting Services Contract will include a Road Plan for any road construction or reconstruction, where applicable.

Log Sale and Purchase Contract: Purchase Agreement between the State and Purchaser(s) of particular log sorts from the timber sale.

Purchaser: The company or individual that has entered into a Log Sale Contract with the State for individual log sorts from the timber sale area. The Contractor must deliver the designated log sorts to this company or individual. Contractor will likely be delivering different log sorts to different purchasers under the Harvesting Services Contract.

State: The Washington State Department of Natural Resources, landowner and seller of forest products from the timber sale area. The State is represented by the Region Manager as designated on the contract signature page. Contractual obligations to the State are enforced by the Region Manager or the designated Contract Administrator.

G-010.2 Products Sold and Sale Area

Purchaser was the successful bidder on June 25, 2024 and sale was confirmed on
. The State, as owner, agrees to sell and deliver to the
Purchaser logs meeting the log sort specifications as described in the G-022.2 clause.
Logs will be delivered from the GHOST TOWN SORTS Timber Sale described as
parts of Sections 16, and 17 all in Township 10 North, Range 2 East W.M., in Cowlitz
County.

G-022.2 Sorting Specifications

Purchaser shall accept and pay for delivery of log sorts by a state selected contractor to the designated Purchaser location that meets the following specifications:

Agreement	Sort	Description	Destination
No.	#		
106333	5	WW 5"+	

G-024.2 Manufacturing Standards

All forest products except poles, produced and sold under this contract will be manufactured to maximize the amount of logs meeting preferred log lengths and to achieve the average log length listed.

Agreement	Sort	Scaling
No.	#	Rule

6/13/2024 2 of 16 Agreement No. 30-0106333

106333	5	WS
100000	_	~

Average Log Length	Preferred Log Lengths
N/A	

"WS" indicates that west side scaling rules apply. Minimum trim is 8 inches per scaling segment for west side scaling rules. "ES" indicates that east side scaling rules apply. Minimum trim is 4 inches per scaling segment for east side scaling rules.

Poles produced under this contract will be manufactured to ANSI specifications (American National Standard Specifications and Dimensions for Wood Poles), in force at the time of signing this contract.

- a. Sweep will be limited to within the bole of the log as measured using a tape stretched between the centers of each end of the log.
- b. Logs approved by the state for peelers shall be chuckable with no more than a 2 inch diameter area of rot within a 5 inch diameter circle located at the center of either end of the log.
- c. Limbs and knots shall be cut flush, with no more than 15 percent of a log having limbs or knots over 2 inches in diameter extending more than 2 inches above the surface of the log.

G-026.2 Log Delivery Destination

Purchaser shall accept logs delivered to the destination as described in the G-022.2 clause. Purchaser may make a written request to the State for a change in log delivery destination or scaling or weighing location. If agreeable and in the best interest of the State, the State may approve the Purchaser's request. Written approval must be granted by the State prior to log delivery to a new destination or use of a new scaling or weighing facility.

Increased haul distance shall result in an increase in the P-028.2 log delivery payment rate in an amount to be calculated by the State. In no circumstance shall the payment rate for delivered logs be reduced as a result of a state approved delivery destination or scaling or weighing facility change.

Purchaser may refuse loads delivered to the wrong destination.

G-027.2 Log Delivery Schedule and Conditions

- a. Delivery hours Purchaser agrees to accept logs from the Contractor at the Purchaser's delivery location during Purchaser's working hours or at least between the hours of 8:00 a.m. and 5:00 p.m., Monday through Friday, except legal holidays unless otherwise agreed upon by the State.
- b. Improperly loaded trucks It is understood and agreed that the Purchaser incurs no obligation to accept improperly or illegally loaded trucks in its

6/13/2024 3 of 16 Agreement No. 30-0106333

- facility. Any truck so loaded may be directed to vacate the yard and shall remain the responsibility of the harvesting contractor. The Purchaser shall notify the State within 24 hours of any load (s) rejected and specify the reasons why.
- c. Log Delivery Interruptions Purchaser may schedule times in which delivery of logs will not be accepted. The Purchaser shall notify the Contract Administrator at least five (5) working days before the scheduled interruption or closure occurs. The duration of the log delivery interruption shall not exceed seven (7) consecutive working days or a total of ten (10) working days over the duration of the contract term. If Purchaser's scheduled delivery interruption exceeds contract requirements and causes the State harm, Purchaser will be in breach of contract and subject to liquidated damages as per the D-026.2 and D-027.2 clauses, unless Purchaser and the State have made a prior agreement in writing to mitigate potential harm to the State.
- d. Required Acceptance of Daily Load Deliveries and Notification If the State is harmed by purchaser's refusal to accept up to 10 truck deliveries of any one sort per day, Purchaser will be in breach of contract and subject to damages as per the D-026.2 and D-027.2 clauses. A truck delivery is all the wood delivered including sorts on super trucks, mule trains and pups brought to the delivery point by a single truck. The Purchaser shall notify the Contract Administrator at least 48 hours in advance if:
 - 1. Purchaser intends to limit the number of truck deliveries accepted on any day to less than that listed above, or
 - 2. Purchaser intends to limit the number of truck deliveries accepted on any day to the number listed above.
- e. State Notification to Purchaser The State will notify the Purchaser when it anticipates or schedules an interruption of deliveries and when it anticipates the number of truck deliveries on any day will exceed the number listed above.
- f. If payments are not received or, the State determines that the payment security has become unsatisfactory or, a demand is made against the payment security under the P-045.2 clause the State shall suspend deliveries until such time as the violation has been remedied. Any suspension of deliveries due to late payment or inadequate payment security will be considered a Log Delivery Interruption under (c) of this clause.

G-030.2 Contract Term and Expiration Date

Purchaser agrees to accept and pay for forest products delivered through the period ending December 15, 2024.

6/13/2024 4 of 16 Agreement No. 30-0106333

G-050.2 Contract Term Extension

Contract extensions and any other conditions subject to the extension as agreed to by the Purchaser and State, must be formalized in writing, signed by Purchaser and State.

G-054.2 Early Contract Termination

The State may terminate this contract in whole or in part by giving fifteen (15) days written notice to the Purchaser when it is in the best interests of the State. If this contract is so terminated, the State shall be liable only for the return of that portion of the initial deposit that is not required for payment, and the return of unapplied payments. The State shall not be liable for damages, whether direct or consequential.

G-056.2 Force Majeure

No Party shall be liable for any failure to perform its obligations, other than payments due, where such failure is as a result of Acts of Nature (including fire, flood, earthquake, storm, or other natural disaster), war, act of foreign enemies, hostilities (whether war is declared or not), terrorist activities, government sanction, fire, labor dispute, strike or lockout.

Any Party asserting Force Majeure as an excuse shall have the burden of proving that reasonable steps were taken (under the circumstances) to minimize delay or damages caused by foreseeable events, that all non-excused obligations were substantially fulfilled, and that the other Party was timely notified of the likelihood or actual occurrence which would justify such an assertion, so that other prudent precautions could be contemplated.

In the event of Force Majeure, the State reserves the right to terminate this agreement in accordance with clause G-054.2 'Early Contract Termination'.

G-060.2 Exclusion of Warranties

The PARTIES AGREE that the IMPLIED WARRANTIES OF MERCHANTABILITY AND FITNESS FOR A PARTICULAR PURPOSE and ALL OTHER WARRANTIES EXPRESSED OR IMPLIED ARE EXCLUDED from this transaction and shall not apply to the goods to be harvested or sold. For example, THE FOLLOWING SPECIFIC MATTERS ARE NOT WARRANTED, and are EXCLUDED from this transaction:

- a. The MERCHANTABILITY of the forest products. The use of the term "merchantable" in any document is not intended to vary the foregoing.
- b. The CONDITION of the forest products. The forest products will be conveyed "AS IS."
- c. THE VOLUME, WEIGHT, QUANITY, OR QUALITY, of the forest products to be harvested. The descriptions of the forest products to be conveyed, are estimates only, made solely for administrative and identification purposes. The timing of forest product deliveries.

6/13/2024 5 of 16 Agreement No. 30-0106333

d. Items contained in any other documents prepared for or by the State.

G-065 Regulatory Disclaimer

The State disclaims any responsibility for, or liability relating to, regulatory actions by any government agency, including actions pursuant to the Forest Practices Act, Ch. 76.09 RCW that may affect the operability of the timber sale.

G-070.2 Limitation on Damage

In the event of a breach of any provision of this contract by the State, the liability of the State shall be limited to return of the unused initial deposit and unapplied payments to the Purchaser. The State shall not be liable for any damages, whether direct, incidental, or consequential.

G-112.2 Title

The State hereby warrants that State is the owner of said logs and has the right to sell same, free of liens, encumbrances, or claims, but subject to trade restrictions promulgated in WAC 240-15-015. Purchaser assumes title and all risk and responsibility for said logs upon delivery.

G-116.2 Sustainable Forestry Initiative® (SFI®) Certification

Forest products purchased under this contract are certified as being in conformance with the Sustainable Forestry Initiative 2022 Forest Management Standard under certificate number: BVC-SFIFM-018227.

G-160.2 Agents

The State's rights and duties will be exercised by the Region Manager at Castle Rock, Washington. The Region Manager will notify Purchaser in writing who is responsible for administering the contract. The Region Manager has sole authority to waive, modify, or amend the terms of this contract in the manner prescribed in clause G-180. No agent, employee, or representative of the State has any authority to bind the State to any affirmation, representation, or warranty concerning the logs conveyed beyond the terms of this contract.

The Purchaser agrees to notify the State in writing of their authorized representative at the log delivery destination who will be readily available and who shall be authorized to receive, on behalf of the Purchaser any instructions or notices given by the State in regard to performance under this contract, and any limits to this person's authority.

G-180 Modifications

Waivers, modifications, or amendments of the terms of this contract must be in writing signed by Purchaser and the State.

G-190 Contract Complete

This contract is the final expression of the Parties' agreement. There are no understandings, agreements, or representations, expressed or implied, which are not specified in this contract.

6/13/2024 6 of 16 Agreement No. 30-0106333

G-200.2 Notice

Notices required to be given under the following clauses shall be in writing and shall be delivered to the State or Purchaser's authorized agent or sent by certified mail to the Purchaser's address of record, so that their receipt may be acknowledged.

G-026.2 Log Delivery Destination G-027.2 Log Delivery and Schedule Conditions G-210.2 Violation of Contract

All other notices required to be given under this contract shall be in writing and delivered to their respective authorized agent or mailed to the Party's post office address. Parties agree to notify the other of any change of mailing address.

G-210.2 Violation of Contract

- a. If Purchaser violates any provision of this contract, the Contract Administrator, by written notice, may suspend delivery of further loads of forest products. If the violation is capable of being remedied, the Purchaser has five (5) days after receipt of suspension notice to remedy the violation. If the violation cannot be remedied (such as violation of WAC 240-15-015) or Purchaser fails to remedy the violation within five (5) days after receipt of a suspension notice, the State may terminate the rights of the Purchaser under this contract and collect damages as described in the damages clause in this contract.
- b. The State has the right to remedy the breach in the absence of any indicated attempt by the Purchaser or if Purchaser is unable, as determined by the State, to remedy the breach. Any expense incurred by the State shall be charged to Purchaser and shall be paid within thirty (30) days of receipt of billing.
- c. If Purchaser's violation is a result of a failure to make payment to the State when due, in addition to (a.) above, interest shall accrue on the unpaid balance at 12 percent per annum, beginning the date payment was due. The State may secure payments from the security provided.

G-240.2 Dispute Resolution

The following procedures apply in the event of a dispute regarding interpretation or administration of this contract and the parties agree that these procedures must be followed before a lawsuit can be initiated.

- a. In the event of a dispute, Purchaser must make a written request to the Region Manager for resolution prior to seeking other relief.
- b. The Region Manager will issue a written decision on Purchaser's request within five business days.

6/13/2024 7 of 16 Agreement No. 30-0106333

- c. Within five business days of receipt of the Region Manager's decision, the Purchaser may make a written request for resolution to the Deputy Supervisor Uplands of the Department of Natural Resources.
- d. Unless otherwise agreed, the Deputy Supervisor Uplands will hold a conference within 15 calendar days of the receipt of Purchaser's request for review of the Region Manager's written decision. Purchaser and the Region Manager will have an opportunity to present their positions. The Deputy Supervisor Uplands will issue a decision within a reasonable time of being presented with both Parties' positions.

G-252.2 Forest Excise Tax

Purchaser shall be responsible for payment of all forest excise taxes pursuant to chapter 84.33 RCW.

G-253.2 Harvesting Cost Information

The State agrees to supply all harvesting cost information to the Purchaser for their consideration in payment of forest excise taxes.

G-260 Venue

This contract shall be governed by the laws of the State of Washington. In the event of a lawsuit involving this contract, venue shall be proper only in Thurston County Superior Court.

G-330.2 Contract Review

Purchaser may arrange with the Contract Administrator to review the provisions of this contract prior to the delivery of forest products.

Section P: Payments and Securities

P-010 Initial Deposit

Purchaser paid DATA MISSING initial deposit, which will be maintained pursuant to RCW 79.15.100(3). If the operating authority on this contract expires without Purchaser's payment of the full amount specified in the 'Payment for Forest Products' clause, the initial deposit will be immediately forfeited to the State, and will be offset against Purchaser's remaining balance due. Any excess initial deposit funds not needed to ensure full payment of the contract price, or not needed to complete any remaining obligations of the Purchaser existing after contract expiration, will be refunded to the Purchaser.

P-028.2 Payment for Forest Products Delivered

Purchaser agrees to pay the State for delivered forest products at the following rate:

\$0.00/Ton

6/13/2024 8 of 16 Agreement No. 30-0106333

Purchaser agrees to increase the above delivered payment rate as approved by the State in the event the location of delivery is changed per the G-026.2 clause.

Purchaser will not be billed for any delivered logs that are scaled as containing metal.

P-036.2 Missorts and Payment Reduction for Delivered Forest Products

Forest Products delivered that do not meet the sorting specifications in G-022.2 are considered mis-sorts. Purchaser receiving mis-sort Forest Products is required to pay the State at the bid price under this contract.

However, when mis-sorted Forest Products amount to more than DATA MISSING% of the total delivered sort volume, Purchaser may request approval for payment reduction for delivered volume exceeding the mis-sort threshold.

Requests for payment reduction must be submitted to the State in writing prior to contract expiration. Eligibility for mis-sort payment reduction is subject to State approval and shall be determined by the State's delivered product analysis. Forest Products determined by the State eligible for mis-sort price reduction are not eligible for any other price adjustments.

Payment reduction for Forest Products deemed mis-sorted will be calculated as follows:

Payment Reduction = $(B \times M) \times R$ Where:

B = Bid rate from P-028.2 clause

M = Mis-sorted volume exceeding threshold excluding utility

R = Reduction factor*

0.2 for diameter mis-sort

0.3 for high quality mis-sort

*Logs eligible for payment reduction based on multiple reduction factors will be calculated at the higher payment reduction factor.

Third-party scaling organization information is required to determine Scribner mbf for payment reduction purposes. Value will be derived from the applicable sort value as described in this contract.

Scale information for determining mis-sort payment reduction eligibility must be obtained from roll-out scale. Truck-ramp, sample scaling, and/or bundle scaling information is not acceptable for determining eligibility.

Purchaser's exclusive remedy for mis-sorts shall be the payment reduction described in this clause, notwithstanding other provisions in the Uniform Commercial Code

6/13/2024 9 of 16 Agreement No. 30-0106333

P-037.2 Mismanufacture and Payment Reduction for Delivered Forest Products

Forest Products delivered that do not meet preferred log length specifications or multiples or combinations of preferred lengths and Forest Products delivered not meeting manufacturing standards as described in clause G-024.2 are considered mismanufactured. Purchaser receiving mis-manufactured Forest Products is required to pay the State at the bid price under this contract.

However, when mis-manufactured Forest Products amount to more than DATA MISSING% of the total delivered sort volume, Purchaser may request approval for payment reduction for delivered volume exceeding the mis-manufacture threshold.

Requests for payment reduction must be submitted to the State in writing prior to contract expiration. Eligibility for mis-manufacture payment reduction is subject to State approval and shall be determined by the State's delivered product analysis. Forest Products determined by the State eligible for mis-manufacture price reductions are not eligible for any other price adjustments.

Payment reduction for Forest Products deemed mis-manufactured will be calculated as follows:

Payment Reduction = $(B \times M) \times (0.2)$ Where:

B = Bid rate from P-028.2 clause

M = Mis-manufactured volume exceeding threshold excluding utility

Third-party scaling organization information is required to determine Scribner mbf for payment reduction purposes. Value will be derived from the applicable sort value as described in this contract.

Scale information for determining mis-manufacture payment reduction eligibility must be obtained from roll-out scale. Truck-ramp, sample scaling, and/or bundle scaling information is not acceptable for determining eligibility.

Purchaser's exclusive remedy for mis-manufacture shall be the payment reduction described in this clause, notwithstanding other provisions in the Uniform Commercial Code.

P-039.2 Tonnage Sort Payment Reduction Requirements

Purchaser must provide a plan in writing, acceptable to the State, to acquire third party Scribner mbf scaling information in order to be eligible for a payment reduction for a tonnage sort according to clauses P-036.2 or P-037.2. Logs delivered and accepted by the Purchaser prior to the State's acceptance of Purchaser's written payment reduction plan are not eligible for payment reduction.

6/13/2024 10 of 16 Agreement No. 30-0106333

Failure of Purchaser to provide sample scale data in a timely, accurate and legible basis will void an approved sample scale plan.

An approved payment reduction plan can be voided at the sole discretion of the State.

For the purpose of tonnage sort payment reduction requests, preferred log lengths for tonnage sawlog sorts shall include the following plus any additional lengths identified in clause G-024.2:

Species Type Preferred Lengths

Conifer Sorts 16', 20', 24', 26', 32', 40'

Hardwood Sorts 18', 20', 26', 28', 30', 36', 38', 40'

P-040.2 Weighing and Scaling Costs

Purchaser agrees to pay for all weighing costs for logs delivered regardless if logs are purchased on a weight or scale basis. In addition, Purchaser agrees to pay for all scaling costs for logs delivered on a scale basis. Purchaser also agrees to pay for all costs associated with the transmission and reporting of scale or weight data.

P-045.2 Guarantee of Payment

Prior to the delivery of forest products and at a date determined by the State, Purchaser shall guarantee payment to the State for products delivered by posting with the State an approved payment security. If the Purchaser has purchased more than one sort, the payment securities may be consolidated for all the sorts. Acceptable payment security includes cash, certificate of deposit assignment, payment bond, savings account assignment, or irrevocable bank letter of credit.

The amount of payment security shall be determined by the State. The amount of payment security shall represent at least 30 days value of forest product deliveries. Payment security for products delivered will be used to guarantee payment to the State for late or non-payments.

If at any time the State determines that the security has become unsatisfactory or a demand is made against the payment security, the Purchaser agrees to increase the amount or replace the security with one acceptable to the State within 5 business days. Failure to increase the amount or replace the security is considered a breach of contract.

P-050.2 Billing and Payment Procedure for Forest Products Delivered

The State will compute and forward to Purchaser a billing statement of charges for forest products delivered during the billing period at the delivered rate shown in P-028.2 clause. After receipt of the billing statement, Purchaser's payment must be received by the Department of Natural Resources on or before the due date shown on the billing statement. Purchaser agrees to make payment, payable to the Department of Natural Resources. Failure to pay on time for forest products delivered is considered a breach of contract.

6/13/2024 11 of 16 Agreement No. 30-0106333

Included with the billing statement will be a summary report for the billing period compiled by the State or their log and load reporting service.

The State will adjust final billings to account for any State approved payment reductions.

P-080 Payment Account Refund

Advance payments made under P-045 or P-045.2 remaining on account above the value for the charges shall be returned to Purchaser within 30 days following the final report of charges. Refunds not made within the 30 day period will accrue interest at the interest rate, as established by WAC 332-100-030, computed on a daily basis until paid.

Section L: Log Definitions and Accountability

L-010.2 Forest Products Conveyed

Forest products conveyed are logs or parts of logs delivered meeting the sorting criteria defined by clause G-022.2 and manufacturing standards defined by clause G-024.2 of this contract

L-014.2 Sorts Delivered to Incorrect Destination

Purchaser has agreed to purchase the sort as described in the G-022.2 clause. In the event a load from a different sort is delivered to Purchaser, Purchaser may reject the load. If Purchaser receives an incorrectly delivered load, they shall notify the State within 24 hours. If the Purchaser accepts the load, provisions in the P-035.2 or P-036.2 clause may apply.

L-071.2 Log and Load Reporting Service

This contract may at the States discretion, require the services of a State approved third party log and load reporting service. Purchaser shall ensure log volume measurement, weight, or scale and weight data for each load is received by the log and load reporting service within 1 business day of logs being measured or weighed.

If during the term of this contract, the State discontinues use of the Log and Load Reporting Service, the State will notify the Purchaser in writing, and will approve an alternative log and load reporting process.

L-080 Scaling Rules

Determination of volume and grade of any forest products shall be conducted by a state approved third party scaling organization and in accordance with the Westside log scaling and grading rules and Scribner Volume Table, revised July 1, 1972, contained in the Northwest Log Rules Eastside and Westside Log Scaling Handbook (developed and produced by the Northwest Log Rules Advisory Group) and in effect on the date of confirmation of this contract.

Special scaling specifications shall be noted on the State's Brand Designation form which is hereby incorporated to this contract by reference.

6/13/2024 12 of 16 Agreement No. 30-0106333

L-110 State Approval of Log Scaling and Weighing Locations

Forest Product measurement and weighing facilities required by this contract must be approved by the State. Forest products sold under the contract which require log scaling shall be scaled, measured, or counted by a State approved third party log scaling organization. Forest products sold under the contract which require weighing shall be weighed at a location that meets Washington State Department of Agriculture approval.

Prior to forest products being hauled, the Contract Administrator must authorize in writing the use of State approved measurement and/or weighing facilities that are at or enroute to final destinations. Forest products from this sale shall be measured or weighed at facilities, which are currently approved for use by the State and are currently authorized for this sale. The State reserves the right to verify load volume and weights with State employees or contractors at the State's own expense. The State reserves the right to revoke the authorization of previously approved measurement locations.

Section D: Damages

D-010 Liquidated Damages

The clauses in the DAMAGES section of this contract provide for payments by Purchaser to the State for certain breaches of the terms of this contract. These payments are agreed to as liquidated damages and not as penalties. They are reasonable estimates of anticipated harm to the State caused by Purchaser's breach. These liquidated damages provisions are agreed to by the State and Purchaser with the understanding of the difficulty of proving loss and the inconvenience or infeasibility of obtaining an adequate remedy. These liquidated damages provisions provide greater certainty for the Purchaser by allowing the Purchaser to better assess its responsibilities under the contract.

D-026.2 Damages for Delivery Interruptions and Load Non-Acceptance

- a. Purchaser's failure to accept delivery of forest products due to an extended delivery interruption exceeding the limits as described in the G-027.2 (c) clause, results in substantial injury to the State. The Purchaser shall pay the State liquidated damages at a rate of \$1,000.00 per each day of breach, until breach is remedied.
- b. Unless Purchaser and the State have made a prior agreement in writing, Purchaser's failure to accept at least the number of delivered loads as described in the G-027.2 (d) clause, results in substantial injury to the State. The Purchaser shall pay the State liquidated damages at a rate of \$200 per each truck delivery not accepted, until breach is remedied.

D-027.2 Failure to Accept Forest Products Sold

Purchaser's failure to accept all or part of the forest products sold in this agreement prior to expiration or completion of the contract results in substantial injury to the State. Except for reasons other than 'Force Majeure' (G-056.2), either section a. or b. below will apply as determined by the State.

6/13/2024 13 of 16 Agreement No. 30-0106333

- a. When Purchaser's refusal to accept forest products does not prevent further harvesting operations, or forest products can be re-sold to another buyer acceptable to the State, Purchaser shall be liable for and pay State for actual damages plus costs, as determined by the State associated with the administration and re-sale of forest products not accepted by Purchaser under the terms of this contract.
- b. When Purchaser's refusal to accept forest products causes a stoppage of the State's harvesting operations and prevents the State from further harvest of the sale area, the actual damage to the State and associated costs are difficult to assess. The remaining value of all the forest products left in the sale area once the stoppage occurs is not readily ascertainable. Purchaser's failure to perform disrupts the State's management plans. Therefore, Purchaser agrees to pay the State as liquidated damages, a sum calculated using the following formula:

$$LD = (.35V-I) + C+ A - P$$

Where:

LD = Liquidated Damages

V = The stumpage value remaining in the sale area at the date of work stoppage. This will be determined by multiplying the contract bid rate contained in the P-028.2 clause for all sorts originating in the sale area, by the State's estimate of the remaining volume, less the cost of harvesting and delivery associated with each sort.

I = Initial Deposit

C = Costs associated with required harvesting services and road construction services prior to work stoppage but not amortized or paid.

A = Administrative fee = \$2,500.00

P = Advance payments received exceeding the value of logs delivered under this contract.

The above formula reflects the Purchaser's forfeiture of the initial deposit in accordance with clause P-010 by deducting the initial deposit from the amount owed. In no event shall the liquidated damages be less than zero. Interest on the liquidated damage is owed from the date of the work stoppage until final payment, calculated using the following formula:

Interest = $r \times LD \times N$

Where:

r = daily equivalent of an annual interest at current interest rate as established by WAC 332-100-030.

N = Number of days from work stoppage to time of payment

6/13/2024 14 of 16 Agreement No. 30-0106333

D-030.2 Inadequate Log Accountability

Failure to provide weighing and third party scaling information result in substantial injury to the State. The potential loss of accountability is not readily ascertainable. These contractual breaches result in an increase in the potential for the delivery of forest products for which the State receives inadequate payment and causes an increase in the State's administration costs associated with this contract. The actual costs of these breaches are difficult to assess.

For these reasons, Purchaser's payments for forest product delivery under this contract will be increased in the following amounts, as liquidated damages, to compensate the State for these breaches: \$250.00 each time a load weight is not provided as required by the contract, and \$250.00 each time load scale data is not determined and provided by a State approved third party scaling organization in accordance with this contract.

SIGNATURES

This agreement may be executed in any number of counterparts (including by electronic mail in portable document format (.pdf), or by facsimile) each of which shall be deemed an original but all of which, when taken together, shall constitute one and the same Agreement binding on all parties.

IN WITNESS WHEREOF, the Parties hereto have entered into this contract.

	STATE OF WASHINGTON DEPARTMENT OF NATURAL RESOURCES
Purchaser	Scott Sargent Pacific Cascade Region Manager
Print Name	I actific Cascade Region Wanager
Date: Address:	Date:

6/13/2024 15 of 16 Agreement No. 30-0106333

CORPORATE ACKNOWLEDGEMENT (Required for both LLC and Inc. Entities)

STATE OF)		
COUNTY OF)		
On this	day of		, 20	, before me personally
			to me	known to be the of the corporation
and on oath stated th	at (he/she was) (they was)	vere) authorized to	o execute sa	poses therein mentioned id instrument. official seal the day and
		Notary l	Public in and	I for the State of
			-:-44	
		wry appo	ointment exp	JHES .

6/13/2024 16 of 16 Agreement No. 30-0106333



WASHINGTON STATE DEPARTMENT OF NATURAL RESOURCES

FOREST EXCISE TAX ROAD SUMMARY SHEET

Timber Sale Name:	
Application Number:	
EXCISE TAX APPLICABLE ACTIVITIES	
Construction: Road to be constructed (optional and required) but not aband	linear feet doned
Reconstruction: Road to be reconstructed (optional and required) but not aba	linear feet indoned
Abandonment: Abandonment of existing roads not reconstructed under the	linear feet contract
Decommission: Road to be made undriveable but not officially abandoned.	linear feet
Pre-Haul Maintenance: Existing road to receive maintenance work (optional and req	linear feet wired) prior to haul
EXCISE TAX EXEMPT ACTIVITIES	
Temporary Construction: Roads to be constructed (optional and required) and then all	linear feet bandoned
Temporary Reconstruction: Roads to be reconstructed (optional and required) and then	linear feet abandoned

All parties must make their own assessment of the taxable or non-taxable status of any work performed under the timber sale contact. The Department of Revenue bears responsibility for determining forest road excise taxes. The Department of Natural Resources developed this form to help estimate the impact of forest excise taxes. However, the information provided may not precisely calculate the actual amount of taxes due. The Department of Revenue is available for consultation by calling 1.800.548.8829. (Revised 9/18)

Region:

PRE-CRUISE NARRATIVE

Sale Name: Ghost Town	Region: Pacific Cascade			
Agreement #: 30-104392	District: St Helens			
Contact Forester:Emily Haffner Phone / Location: 360-520-1046	County(s): Choose a county, Cowlitz			
Alternate Contact:Jacob Harvey Phone / Location: (360) 703-4896	Other information: Click here to enter text.			

Type of Sale: Log Sort (Contract harvest)	
Harvest System: Ground based Click here to enter text.	91
Harvest System: Uphill Cable Click here to enter text.	9
Enter % of sale acres	
Harvest System: Select harvest system Click here to enter text.	Click here to enter percent sale acres.

UNIT ACREAGES AND METHOD OF DETERMINATION:

Unit #	Lacal Dannin Gara	Grant or Trust	Gross Proposal Acres	Deductions from Gross Acres (No harvest acres)				cres	Acreage
Harves t R/W or RMZ WMZ	Legal Description (Enter only one legal for each unit) Sec/Twp/Rng			RMZ/ WMZ Acres	Leave Tree Acres	Existing Road Acres	Other Acres (describe)	Net Harvest Acres	(List method and error of closure if applicable)
1	16 T10N R02E	03	23	9	1	0	0	13	GPS (Garmin)
2	16 T10N R02E	03	126	20	7	3	0	97	GPS (Garmin)
3	16 T10N R02E	03	32	7	3	0	0	21	GPS (Garmin)
4	16 T10N R02E	03	127	22	11	0	0	94	Combination
5	16 T10N R02E	03	8	2	1	0	0	5	Combination
6	16 T10N R02E	03	9	5	0	0	0	4	Combination
ROW U7 (Private)	17 T10N R02E		2	0	0	0	0	2	GPS (Garmin)
ROW U8	16 T10N R02E	03	1	0	0	0	0	1	
TOTA L ACRES			328	65	23	3	0	237	

HARVEST PLAN AND SPECIAL CONDITIONS:

Unit #	Harvest Prescription:	Special	Other conditions (#
	(Leave, take, paint color, tags,	Management areas:	leave trees, etc.)
	flagging etc.)		
	Bounded by white "Timber Sale		
Unit 1	Boundary" tags with pink	Variable harvest	114 clumped,1
	flagging, and the 2418A-1 Road.	retention	scattered leave tree
	Bounded by white "Timber Sale		
	Boundary" tags with pink		
Unit 2	flagging, the 2418A-1 Road, the		
	2418A-2 road, and reprod/private	Variable harvest	860 clumped, 15
	property with carsonite posts.	retention	scattered leave tree
	Bounded by white "Timber Sale		
	Boundary" tags with pink		
Unit 3	flagging, the 2418A-2 road, and		287 clumped, 3
Omi 3	reprod/private property.	Variable harvest	scattered leave trees
		retention	
	Bounded by white "Timber Sale		
	Boundary" tags with pink		
Unit 4	flagging, the 2418 road, the		
Omt 4	2418B road, and reprod/private		
	property with carsonite	Variable harvest	1035 clumped, 20
	posts.	retention	scattered leave trees
	Bounded by white "Timber Sale		
	Boundary" tags with pink		
Unit 5	flagging, and private property		
	marked with white carsonite posts	Variable harvest	70 clumped leave
	and pink flagging.	retention	trees
	Bounded by white "Timber Sale		
	Boundary" tags with pink		
Unit 6	flagging, and private property		
	marked with white carsonite posts	Variable harvest	66 clumped leave
	and pink flagging.	retention	trees
ROW U7		Variable harvest	
10 11 07	Bounded by pink flagging.	retention	
	Bounded by Orange "Right-of-		
ROW U8	Way Boundary" tags with pink	Variable harvest	
	flagging.	retention	

OTHER PRE-CRUISE INFORMATION:

Unit#	Primary, secondary	Access information	Photos, traverse
	Species /	(Gates, locks, etc.)	maps required
	Estimated Volume		
	(MBF)		
		2411 to the 2418 to the 2418A-1. The	
		2411 has ABA 1-1 lock on the gate. The	
Unit 1		unit is located to the left of the road	
	Douglas fir, western	shortly after turning onto the 2418A-1	
	hemlock / 298 MBF	from the 2418.	See driving map.
		2411 to the 2418 to the 2418A-1. The	
		unit can be accessed thorugh 2418A-1,	
Unit 2	Douglas fir, western	2418A-3, road or walking the old grade	
	hemlock / 1755	for the the 2418A1-A optional	
	MBF	reconstruction road.	See driving map.
		2411 to the 2418 to the 2418A-1 to the	
Unit 3	Douglas fir, western	2418A-2 road. The unit is located to the	
Omi 3	hemlock / 396	left of the road about 1/4 mile after	
	MBF	turning onto the 2418A-2 road.	See driving map.
		2411 to the 2418 road. The unit is to the	
		right of the 2418 road. Can also access	
		the unit from the 2418B road that	
Unit 4		branches off the 2418 after passing	
	Douglas fir, western	2418A-1 intersection. Unit is to the left	
	hemlock / 3226	of the 2418B road and can walk the old	
	MBF	2418B-1 road grade into the unit.	See driving map.
		2411 to the 2410 to the 2410c-1 road.	
Unit 5	Douglas fir, western	Unit can be accessed by walking down	
Omi 3	hemlock / 135	the old road grade/skid trail until the	
	MBF	property line.	See driving map.
		2411 to the 2410. The unit is to the left	
		of the road about a mile into the 2410	
Unit 6		after turimg onto it from the 2411. Unit	
	Douglas fir, western	can be accessed by walkig up a flagged	
	hemlock / 135 MBF	skid trail into the unit.	See driving map.
TOTAL	50.45 MDE		
MBF	5945 MBF		

REMARKS:		

Prepared By: Emily Haffner	Title: Forester I	CC:
Date: 07/06/22		

Timber Sale Cruise Report Ghost Town Sorts

Sale Name: GHOST TOWN SORTS

Sale Type: SORT

Region: PACIFIC CASC, PACIFIC CASC

District: ST.HELENS, ST.HELENS

Lead Cruiser: AMDouglas

Other Cruisers: BEWarnstadt, DBuchanan

Cruise Narrative:

Location:

Ghost Town Sorts is located just off Highway 504, 9 miles east of Toutle, WA. Most of the sale has direct access from the 2418 network of forest roads.

Cruise Design:

245 plots were used to tally 1450 trees. 619 trees were measured.

Diameters were recorded to the nearest whole inch. Bole heights were measured to a 5" top or estimated break point.

Trees were segmented into lengths based on a preference for long logs and taking into account location of defect. Preferred length for conifers is 40'. Preferred length for hardwoods is 30'.

Plots that landed in leave tree areas were dropped from the cruise.

Timber Quality:

Ghost town is mostly composed of plantation-style Douglas-fir with some western hemlock and red alder mixed in. Minor spike knots were observed in some trees. Small pockets of fungal-driven mortality are scattered around the sale but are not extensive.

Logging and Stand Conditions:

Sale is mostly flat. Proposed harvesting methods are 91% ground-based, 9% uphill cable. Understory brush is light and conducive to foot travel.

Timber Sale Notice Volume (MBF)

				MBF Volume by Grade					
Sp	DBH	Rings/In	Age	All	2 Saw	3 Saw	4 Saw	Utility	
DF	14.8	6.5		3,593	822	2,161	576	35	
WH	16.0			1,164	487	502	153	20	
RA	11.8			753	37	65	630	21	
MA	14.9			5		2	2	0	
RC	30.0			3		2	0		
ALL	14.5	6.4		5,518	1,346	2,733	1,362	77	

Timber Sale Notice Weight (tons)

	Tons by Grade										
Sp	All	2 Saw	3 Saw	4 Saw	Utility						
DF	29,702	6,265	18,109	5,060	268						
WH	10,813	3,993	4,984	1,643	193						
RA	6,608	283	510	5,668	148						
MA	47		20	24	3						
RC	30		24	6							
ALL	47,200	10,541	23,646	12,400	612						

Timber Sale Overall Cruise Statistics

BA (sq ft/acre)			V-BAR SE (%)	Net Vol (bf/acre)	
196.3	2.1	116.3	1.0	23,282	2.4

Timber Sale Unit Cruise Design

Unit	Design	Cruise Acres	FMA Acres	N Plots	N Cruise Plots	N Void Plots
GHOST TOWN U1	B1C: VR, 1 BAF (33.61) Measure/ Count Plots, Sighting Ht = 4.5 ft	13.0	13.9	15	9	0
GHOST TOWN U2	B1C: VR, 1 BAF (33.61) Measure/ Count Plots, Sighting Ht = 4.5 ft	97.0	106.4	96	34	0
GHOST TOWN U3	B1C: VR, 1 BAF (33.61) Measure/ Count Plots, Sighting Ht = 4.5 ft	21.0	23.7	21	10	1
GHOST TOWN U4	B1C: VR, 1 BAF (33.61) Measure/ Count Plots, Sighting Ht = 4.5 ft	94.0	105.1	96	33	0
GHOST TOWN U5	B1: VR, 1 BAF (33.61) Measure All, Sighting Ht = 0 ft	5.0	5.6	6	6	0
GHOST TOWN U6	B1: VR, 1 BAF (33.61) Measure All, Sighting Ht = 4.5 ft	4.0	4.7	4	4	0
GHOST TOWN 2418A1 ROW	FX: FR plots (20 tree / acre expansion)	1.0	8.0	2	2	0
2410C-1 ROW	FX: FR plots (20 tree / acre expansion)	2.0		5	5	0
All		237.0	260.2	245	103	1

Timber Sale Log Grade x Sort Summary

					<u>. </u>			D (
Sp	Status	Grade	Sort	Dia	Len	BF Gross			Tons	MBF Net
DF	LIVE	2 SAW	Domestic	13.6	40	3,189	3,085	3.3	5,558.1	731.2
DF	LIVE	2 SAW	HQ-A	12.6	40	44	44	0.0	79.1	10.5
DF	LIVE	2 SAW	HQ-B	13.5	40	353	337	4.5	628.0	79.9
DF	LIVE	3 SAW	Domestic	8.6	40	9,005	8,682	3.6	17,354.6	2,057.7
DF	LIVE	3 SAW	HQ-B	10.5	40	449	434	3.3	754.5	102.9
DF	LIVE	4 SAW	Domestic	5.2	29	2,530	2,429	4.0	5,059.7	575.6
DF	LIVE	CULL	Cull	5.5	7	137	0	100.0	0.0	0.0
DF	LIVE	UTILITY	Pulp	5.4	21	149	148	0.7	267.7	35.0
MA	LIVE	3 SAW	Domestic	11.5	30	11	10	9.6	19.9	2.4
MA	LIVE	4 SAW	Domestic	5.8	27	10	9	7.4	23.8	2.2
MA	LIVE	UTILITY	Pulp	5.0	12	2	2	0.0	2.9	0.5
RA	LIVE	2 SAW	Domestic	12.1	32	171	158	7.6	282.9	37.4
RA	LIVE	3 SAW	Domestic	10.9	30	294	276	6.3	509.5	65.3
RA	LIVE	4 SAW	Domestic	6.5	29	2,782	2,658	4.5	5,667.8	630.0
RA	LIVE	CULL	Cull	5.4	7	100	0	100.0	0.0	0.0
RA	LIVE	UTILITY	Pulp	5.0	20	88	88	0.0	148.0	20.7
RC	LIVE	3 SAW	Domestic	18.1	40	15	11	30.1	24.0	2.5
RC	LIVE	4 SAW	Domestic	8.9	34	2	1	34.7	6.0	0.3
WH	LIVE	2 SAW	Domestic	14.6	40	2,179	2,057	5.6	3,993.0	487.5
WH	LIVE	3 SAW	Domestic	8.8	40	2,196	2,120	3.4	4,983.8	502.4
WH	LIVE	4 SAW	Domestic	5.4	29	672	648	3.6	1,643.2	153.5
WH	LIVE	CULL	Cull	5.7	6	47	0	100.0	0.0	0.0
WH	LIVE	UTILITY	Pulp	6.4	26	87	86	0.6	193.2	20.4

Timber Sale Log Sort x Diameter Bin Summary

Sp	Bin	Status	Sort	Dia	Len	BF Net	Defect %	Tons	MBF Net
DF	< 5	LIVE	Cull	4.9	10	0	100.0	0.0	0.0
DF	5 - 7	LIVE	Pulp	5.4	21	144	0.7	257.8	34.1
DF	5 - 7	LIVE	Cull	5.5	7	0	100.0	0.0	0.0
DF	5 - 7	LIVE	Domestic	5.7	32	4,628	3.6	9,631.0	1,096.7
DF	8 - 11	LIVE	Cull	8.0	7	0	100.0	0.0	0.0
DF	8 - 11	LIVE	Pulp	8.3	13	4	0.0	9.8	0.9
DF	8 - 11	LIVE	Domestic	9.6	40	6,483	3.7	12,783.3	1,536.6
DF	8 - 11	LIVE	HQ-B	10.5	40	434	3.3	754.5	102.9
DF	12 - 19	LIVE	HQ-A	12.6	40	44	0.0	79.1	10.5
DF	12 - 19	LIVE	Domestic	13.5	40	3,085	3.3	5,558.1	731.2

Sp	Bin	Status	Sort	Dia	Len	BF Net	Defect %	Tons	MBF Net
DF	12 - 19	LIVE	HQ-B	13.5	40	337	4.5	628.0	79.9
MA	5 - 7	LIVE	Pulp	5.0	12	2	0.0	2.9	0.5
MA	5 - 7	LIVE	Domestic	6.7	29	9	7.4	23.8	2.2
MA	8 - 11	LIVE	Domestic	11.5	30	10	9.6	19.9	2.4
RA	5 - 7	LIVE	Cull	5.0	6	0	100.0	0.0	0.0
RA	5 - 7	LIVE	Pulp	5.0	20	88	0.0	148.0	20.7
RA	5 - 7	LIVE	Domestic	5.7	30	1,726	4.2	3,583.0	409.2
RA	8 - 11	LIVE	Domestic	9.3	30	1,207	5.2	2,594.3	286.2
RA	8 - 11	LIVE	Cull	9.7	10	0	100.0	0.0	0.0
RA	12 - 19	LIVE	Domestic	12.1	31	158	7.6	282.9	37.4
RC	8 - 11	LIVE	Domestic	8.9	34	1	34.7	6.0	0.3
RC	12 - 19	LIVE	Domestic	18.1	40	11	30.1	24.0	2.5
WH	5 - 7	LIVE	Cull	5.5	6	0	100.0	0.0	0.0
WH	5 - 7	LIVE	Pulp	5.6	22	43	1.1	105.2	10.2
WH	5 - 7	LIVE	Domestic	5.8	32	1,246	2.5	3,102.2	295.2
WH	8 - 11	LIVE	Domestic	9.8	40	1,499	4.2	3,479.0	355.3
WH	8 - 11	LIVE	Pulp	10.5	40	43	0.0	88.0	10.3
WH	12 - 19	LIVE	Domestic	14.6	40	2,080	5.6	4,038.8	492.9

Unit Sale Notice Volume (MBF): GHOST TOWN U1

				MBF Volume by Grade				
Sp	DBH	Rings/In	Age	All	2 Saw	3 Saw	4 Saw	Utility
WH	11.9			120	8	73	39	
DF	12.2			53	4	30	19	
RA	11.1			50	4	4	43	
MA	12.0			2			2	0
ALL	11.7			225	16	107	102	0

Unit Cruise Design: GHOST TOWN U1

Design	Cruise	FMA	N	N Cruise	N Void
	Acres	Acres	Plots	Plots	Plots
B1C: VR, 1 BAF (33.61) Measure/Count Plots, Sighting Ht = 4.5 ft	13.0	13.9	15	9	0

Unit Cruise Summary: GHOST TOWN U1

Sp	Cruised Trees	All Trees	Trees/Plot	Ring-Count Trees
WH	13	32	2.1	0
DF	10	17	1.1	0
RA	13	19	1.3	0
MA	1	1	0.1	0
ALL	37	69	4.6	0

Unit Cruise Statistics: GHOST TOWN U1

Sp	BA (sq ft/acre)	BA CV (%)	BA SE (%)	V-BAR (bf/sq ft)	V-BAR CV (%)	V-BAR SE (%)	Net Vol (bf/acre)	Vol CV (%)	Vol SE (%)
WH	71.7	90.1	23.3	128.4	18.5	5.1	9,203	92.0	23.8
DF	38.1	152.3	39.3	107.3	8.8	2.8	4,087	152.6	39.4
RA	42.6	124.7	32.2	90.4	26.9	7.5	3,850	127.6	33.1
MA	2.2	387.3	100.0	73.8	0.0	0.0	165	387.3	100.0
ALL	154.6	38.4	9.9	111.9	23.7	3.9	17,306	45.1	10.6

Sp	Status	Rx	N	D	DBH	BL	THT	BF Gross	BF Net	Defect %	TPA	ВА	RD	MBF Net
DF	LIVE	CUT	10	ALL	12.0	54	84	4,136	4,087	1.2	48.5	38.1	11.0	53.1
MA	LIVE	CUT	1	ALL	12.0	44	59	174	165	4.9	2.9	2.2	0.6	2.2
RA	LIVE	CUT	13	ALL	11.1	48	70	4,130	3,850	6.8	63.4	42.6	12.8	50.0
WH	LIVE	CUT	13	ALL	11.9	62	88	9,376	9,203	1.8	92.8	71.7	20.8	119.6
ALL	LIVE	CUT	37	ALL	11.7	56	81	17,816	17,306	2.9	207.6	154.6	45.2	225.0
ALL	ALL	ALL	37	ALL	11.7	56	81	17,816	17,306	2.9	207.6	154.6	45.2	225.0

Unit Sale Notice Volume (MBF): GHOST TOWN U2

				MBF Volume by Grade						
Sp	DBH	Rings/In	Age	All	2 Saw	3 Saw	4 Saw	Utility		
DF	13.5	5.3		901	144	550	185	22		
RA	12.0			510	32	40	417	20		
WH	14.6			294	49	186	52	8		
ALL	13.2	5.3		1,705	224	776	655	50		

Unit Cruise Design: GHOST TOWN U2

Design	Cruise	FMA	N	N Cruise	N Void
	Acres	Acres	Plots	Plots	Plots
B1C: VR, 1 BAF (33.61) Measure/Count Plots, Sighting Ht = 4.5 ft	97.0	106.4	96	34	0

Unit Cruise Summary: GHOST TOWN U2

Sp	Cruised Trees	All Trees	Trees/Plot	Ring-Count Trees
DF	107	259	2.7	2
RA	46	166	1.7	0
WH	32	85	0.9	0
ALL	185	510	5.3	2

Unit Cruise Statistics: GHOST TOWN U2

Sp	BA (sq ft/acre)	BA CV (%)	BA SE (%)	V-BAR (bf/sq ft)	V-BAR CV (%)	V-BAR SE (%)	Net Vol (bf/acre)	Vol CV (%)	Vol SE (%)
DF	90.7	95.2	9.7	102.5	27.3	2.6	9,290	99.0	10.1
RA	58.1	111.5	11.4	90.4	24.4	3.6	5,256	114.1	11.9
WH	29.8	152.7	15.6	101.9	33.6	5.9	3,032	156.4	16.7
ALL	178.6	36.1	3.7	98.4	28.6	2.1	17,578	46.0	4.2

Sp	Status	Rx	N	D	DBH	BL	THT	BF Gross	BF Net	Defect %	TPA	ВА	RD	MBF Net
DF	LIVE	CUT	107	ALL	13.5	57	78	9,715	9,290	4.4	91.2	90.7	24.7	901.2
RA	LIVE	CUT	46	ALL	12.0	50	70	5,643	5,256	6.9	74.0	58.1	16.8	509.8

Sp	Status	Rx	N	D	DBH	BL	THT	BF Gross	BF Net	Defect %	TPA	ВА	RD	MBF Net
WH	LIVE	CUT	32	ALL	14.6	57	74	3,116	3,032	2.7	25.6	29.8	7.8	294.1
ALL	LIVE	CUT	185	ALL	13.1	54	75	18,474	17,578	4.8	190.8	178.6	49.2	1,705.1
ALL	ALL	ALL	185	ALL	13.1	54	75	18,474	17,578	4.8	190.8	178.6	49.2	1,705.1

Unit Sale Notice Volume (MBF): GHOST TOWN U3

				MBF Volume by Grade					
Sp	DBH	Rings/In	Age	All	3 Saw	4 Saw	Utility		
DF	12.8	6.0		195	148	45	3		
RA	10.6			125		125			
WH	12.0			31	24	7			
ALL	11.6	6.0		351	171	177	3		

Unit Cruise Design: GHOST TOWN U3

Design	Cruise	FMA	N	N Cruise	N Void
	Acres	Acres	Plots	Plots	Plots
B1C: VR, 1 BAF (33.61) Measure/Count Plots, Sighting Ht = 4.5 ft	21.0	23.7	21	10	1

Unit Cruise Summary: GHOST TOWN U3

Sp	Cruised Trees	All Trees	Trees/Plot	Ring-Count Trees
DF	26	56	2.7	1
RA	24	42	2.0	0
WH	6	10	0.5	0
ALL	56	108	5.1	1

Unit Cruise Statistics: GHOST TOWN U3

Sp	BA (sq ft/acre)	BA CV (%)	BA SE (%)	V-BAR (bf/sq ft)	V-BAR CV (%)	V-BAR SE (%)	Net Vol (bf/acre)	Vol CV (%)	Vol SE (%)
DF	89.6	73.4	16.0	103.7	21.6	4.2	9,292	76.5	16.6
RA	67.2	100.0	21.8	88.9	21.3	4.3	5,974	102.2	22.3
WH	16.0	142.7	31.1	91.5	32.3	13.2	1,465	146.3	33.8
ALL	172.9	37.5	8.2	96.8	23.3	3.1	16,730	44.2	8.8

Sp	Status	Rx	N	D	DBH	BL	THT	BF Gross	BF Net	Defect %	TPA	ВА	RD	MBF Net
DF	LIVE	CUT	26	ALL	12.8	59	81	9,766	9,292	4.9	100.3	89.6	25.1	195.1
RA	LIVE	CUT	24	ALL	10.6	48	70	6,629	5,974	9.9	109.7	67.2	20.6	125.4

Sp	Status	Rx	N	D	DBH	BL	THT	BF Gross	BF Net	Defect %	TPA	ВА	RD	MBF Net
WH	LIVE	CUT	6	ALL	12.0	50	67	1,518	1,465	3.5	20.4	16.0	4.6	30.8
ALL	LIVE	CUT	56	ALL	11.7	53	74	17,913	16,730	6.6	230.4	172.9	50.3	351.3
ALL	ALL	ALL	56	ALL	11.7	53	74	17,913	16,730	6.6	230.4	172.9	50.3	351.3

Unit Sale Notice Volume (MBF): GHOST TOWN U4

				MBF Volume by Grade					
Sp	DBH	Rings/In	Age	All	2 Saw	3 Saw	4 Saw	Utility	
DF	15.5	7.0		2,247	637	1,304	296	10	
WH	17.5			707	428	213	54	13	
RA	12.9			34		10	23		
MA	17.0			3		2	1		
RC	30.0			3		2	0		
ALL	15.8	7.0		2,993	1,065	1,532	373	23	

Unit Cruise Design: GHOST TOWN U4

Design	Cruise	FMA	N	N Cruise	N Void
	Acres	Acres	Plots	Plots	Plots
B1C: VR, 1 BAF (33.61) Measure/Count Plots, Sighting Ht = 4.5 ft	94.0	105.0	96	33	0

Unit Cruise Summary: GHOST TOWN U4

Sp	Cruised Trees	All Trees	Trees/Plot	Ring-Count Trees
DF	173	496	5.2	1
WH	52	148	1.5	0
RA	9	12	0.1	0
MA	1	1	0.0	0
RC	1	1	0.0	0
ALL	236	658	6.9	1

Unit Cruise Statistics: GHOST TOWN U4

Sp	BA (sq ft/acre)	BA CV (%)	BA SE (%)	V-BAR (bf/sq ft)	V-BAR CV (%)	V-BAR SE (%)	Net Vol (bf/acre)	Vol CV (%)	Vol SE (%)
DF	173.7	47.5	4.9	137.6	18.6	1.4	23,902	51.1	5.1
WH	51.8	144.6	14.8	145.2	24.6	3.4	7,525	146.6	15.1
RA	4.2	422.5	43.1	85.2	35.1	11.7	358	424.0	44.7
MA	0.4	979.8	100.0	87.5	0.0	0.0	31	979.8	100.0
RC	0.4	979.8	100.0	85.8	0.0	0.0	30	979.8	100.0
ALL	230.4	29.0	3.0	138.2	22.0	1.4	31,845	36.4	3.3

Sp	Status	Rx	N	D	DBH	BL	THT	BF Gross	BF Net	Defect %	TPA	ВА	RD	MBF Net
DF	LIVE	CUT	173	ALL	15.6	76	101	25,037	23,902	4.5	130.8	173.7	44.0	2,246.8
MA	LIVE	CUT	1	ALL	17.0	58	71	34	31	9.8	0.2	0.4	0.1	2.9
RA	LIVE	CUT	9	ALL	12.9	53	69	406	358	11.8	4.6	4.2	1.2	33.6
RC	LIVE	CUT	1	ALL	30.0	76	96	43	30	30.6	0.1	0.4	0.1	2.8
WH	LIVE	CUT	52	ALL	17.5	72	95	8,075	7,525	6.8	31.0	51.8	12.4	707.3
ALL	LIVE	CUT	236	ALL	15.9	75	99	33,596	31,845	5.2	166.7	230.4	57.7	2,993.5
ALL	ALL	ALL	236	ALL	15.9	75	99	33,596	31,845	5.2	166.7	230.4	57.7	2,993.5

Unit Sale Notice Volume (MBF): GHOST TOWN U5

				MBF Volume by Grade					
Sp	DBH	Rings/In	Age	All	2 Saw	3 Saw	4 Saw		
DF	14.1			97	9	70	18		
WH	15.6			8	3	4	1		
ALL	14.2			105	12	73	19		

Unit Cruise Design: GHOST TOWN U5

Design	Cruise	FMA	N	N Cruise	N Void
	Acres	Acres	Plots	Plots	Plots
B1: VR, 1 BAF (33.61) Measure All, Sighting Ht = 0 ft	5.0	5.6	6	6	0

Unit Cruise Summary: GHOST TOWN U5

Sp	Cruised Trees	All Trees	Trees/Plot	Ring-Count Trees
DF	24	24	4.0	0
WH	2	2	0.3	0
ALL	26	26	4.3	0

Unit Cruise Statistics: GHOST TOWN U5

Sp	BA (sq ft/acre)	BA CV (%)	BA SE (%)	V-BAR (bf/sq ft)	V-BAR CV (%)	V-BAR SE (%)	Net Vol (bf/acre)	Vol CV (%)	Vol SE (%)
DF	134.4	54.8	22.4	144.4	13.9	2.8	19,408	56.5	22.5
WH	11.2	244.9	100.0	141.3	1.3	0.9	1,583	245.0	100.0
ALL	145.6	34.7	14.2	144.1	13.4	2.6	20,991	37.2	14.4

Sp	Status	Rx	N	D	DBH	BL	THT	BF Gross	BF Net	Defect %	TPA	ВА	RD	MBF Net
DF	LIVE	CUT	24	ALL	14.1	79	109	19,985	19,408	2.9	124.0	134.4	35.8	97.0
WH	LIVE	CUT	2	ALL	15.6	83	108	1,641	1,583	3.5	8.4	11.2	2.8	7.9
ALL	LIVE	CUT	26	ALL	14.2	79	109	21,626	20,991	2.9	132.4	145.6	38.6	105.0
ALL	ALL	ALL	26	ALL	14.2	79	109	21,626	20,991	2.9	132.4	145.6	38.6	105.0

Unit Sale Notice Volume (MBF): GHOST TOWN U6

				MBF Volume by Grade							
Sp	DBH	Rings/In	Age	All	2 Saw	3 Saw	4 Saw				
DF	16.2			82	23	48	10				
ALL	16.2			82	23	48	10				

Unit Cruise Design: GHOST TOWN U6

Design	Cruise	FMA	N	N Cruise	N Void
	Acres	Acres	Plots	Plots	Plots
B1: VR, 1 BAF (33.61) Measure All, Sighting Ht = 4.5 ft	4.0	4.7	4	4	0

Unit Cruise Summary: GHOST TOWN U6

Sp	Cruised Trees	All Trees	Trees/Plot	Ring-Count Trees
DF	20	20	5.0	0
ALL	20	20	5.0	0

Unit Cruise Statistics: GHOST TOWN U6

Sp	BA (sq ft/acre)				V-BAR CV (%)		Net Vol (bf/acre)	Vol CV (%)	Vol SE (%)
DF	168.1	32.7	16.3	122.1	14.5	3.3	20,515	35.7	16.7
ALL	168.1	32.7	16.3	122.1	14.5	3.3	20,515	35.7	16.7

Sp	Status	Rx	N	D	DBH	BL	THT	BF Gross	BF Net	Defect %	TPA	ВА	RD	MBF Net
DF	LIVE	CUT	20	ALL	16.2	74	95	21,383	20,515	4.1	117.4	168.1	41.8	82.1
ALL	LIVE	CUT	20	ALL	16.2	74	95	21,383	20,515	4.1	117.4	168.1	41.8	82.1
ALL	ALL	ALL	20	ALL	16.2	74	95	21,383	20,515	4.1	117.4	168.1	41.8	82.1

Cruise Unit Report GHOST TOWN 2418A1 ROW

Unit Sale Notice Volume (MBF): GHOST TOWN 2418A1 ROW

				MBF Volume by Grade					
Sp	DBH	Rings/In	Age	All	2 Saw	3 Saw	4 Saw		
RA	9.9			9		1	8		
DF	15.0			8	2	5	1		
WH	15.5			3		3	1		
ALL	12.0			21	2	9	9		

Unit Cruise Design: GHOST TOWN 2418A1 ROW

Design	Cruise Acres	FMA Acres	N Plots	N Cruise Plots	N Void Plots
FX: FR plots (20 tree / acre expansion)	1.0	0.8	2	2	0

Unit Cruise Summary: GHOST TOWN 2418A1 ROW

Sp	Cruised Trees	All Trees	Trees/Plot	Ring-Count Trees
RA	13	13	6.5	0
DF	5	5	2.5	0
WH	2	2	1.0	0
ALL	20	20	10.0	0

Unit Cruise Statistics: GHOST TOWN 2418A1 ROW

Sp	BA (sq ft/acre)	BA CV (%)	BA SE (%)	V-BAR (bf/sq ft)	V-BAR CV (%)	V-BAR SE (%)	Net Vol (bf/acre)	Vol CV (%)	Vol SE (%)
RA	70.1	47.7	33.7	125.6	19.0	5.3	8,800	51.3	34.1
DF	61.2	141.4	100.0	136.2	10.4	4.6	8,340	141.8	100.1
WH	26.2	9.1	6.4	130.8	10.4	7.3	3,430	13.8	9.8
ALL	157.6	32.3	22.8	130.5	15.7	3.5	20,570	35.9	23.1

Unit Summary: GHOST TOWN 2418A1 ROW

Sp	Status	Rx	N	D	DBH	BL	THT	BF Gross	BF Net	Defect %	TPA	BA	RD	MBF Net
DF	LIVE	CUT	5	ALL	15.0	74	99	8,510	8,340	2.0	49.9	61.2	15.8	8.3
RA	LIVE	CUT	13	ALL	9.9	53	88	9,250	8,800	4.9	131.1	70.1	22.3	8.8
WH	LIVE	CUT	2	ALL	15.5	71	88	3,670	3,430	6.5	20.0	26.2	6.7	3.4
ALL	LIVE	CUT	20	ALL	12.0	60	91	21,430	20,570	4.0	201.0	157.6	44.8	20.6
								15 of 18	3					

Sp	Status	Rx	N	D	DBH	BL	THT	BF Gross	BF Net	Defect %	TPA	ВА	RD	MBF Net
ALL	ALL	ALL	20	ALL	12.0	60	91	21,430	20,570	4.0	201.0	157.6	44.8	20.6

Cruise Unit Report 2410C-1 ROW

Unit Sale Notice Volume (MBF): 2410C-1 ROW

				MBF Volume by Grade					
Sp	DBH	Rings/In	Age	All	2 Saw	3 Saw	4 Saw	Utility	
RA	14.3			26	1	10	14	1	
DF	14.1			9	2	5	2		
WH	12.0			1		1		0	
ALL	14.2			36	3	16	16	1	

Unit Cruise Design: 2410C-1 ROW

Design	Cruise Acres	FMA Acres	N Plots	N Cruise Plots	N Void Plots
FX: FR plots (20 tree / acre expansion)	2.0		5	5	0

Unit Cruise Summary: 2410C-1 ROW

Sp	Cruised Trees	All Trees	Trees/Plot	Ring-Count Trees
RA	29	29	5.8	0
DF	9	9	1.8	0
WH	1	1	0.2	0
ALL	39	39	7.8	0

Unit Cruise Statistics: 2410C-1 ROW

Sp	BA (sq ft/acre)	BA CV (%)	BA SE (%)	V-BAR (bf/sq ft)	V-BAR CV (%)	V-BAR SE (%)	Net Vol (bf/acre)	Vol CV (%)	Vol SE (%)
RA	128.5	18.2	8.1	99.9	22.3	4.1	12,836	28.8	9.1
DF	39.0	91.3	40.8	117.8	14.8	4.9	4,596	92.5	41.1
WH	3.1	223.6	100.0	109.5	0.0	0.0	344	223.6	100.0
ALL	170.7	29.0	13.0	104.2	20.7	3.3	17,776	35.7	13.4

Unit Summary: 2410C-1 ROW

Sp	Status	Rx	N	D	DBH	BL	THT	BF Gross	BF Net	Defect %	TPA	ВА	RD	MBF Net
DF	LIVE	CUT	9	ALL	14.1	67	91	4,780	4,596	3.8	36.0	39.0	10.4	9.2
RA	LIVE	CUT	29	ALL	14.3	58	75	13,104	12,836	2.0	115.2	128.5	34.0	25.7
WH	LIVE	CUT	1	ALL	12.0	55	75	344	344	0.0	4.0	3.1	0.9	0.7
ALL	LIVE	CUT	39	ALL	14.2	60	79	18,228	17,776	2.5	155.2	170.7	45.3	35.6
								17 of 18	3					

Sp	Status	Rx	N	D	DBH	BL	THT	BF Gross	BF Net	Defect %	TPA	ВА	RD	MBF Net
ALL	ALL	ALL	39	ALL	14.2	60	79	18,228	17,776	2.5	155.2	170.7	45.3	35.6

WASHINGTON TO THE PARTY OF THE
OF MATURAL !

Forest Practices Application/Notification **Notice of Decision**

Decision

■ Approved

□ Disapproved

FPA/N Classification

No additional conditions.

■ Class III

Conditions on Approval/Reasons for Disapproval

□ Withdrawn

☐ Closed

☐ Class II

□ Notification Accepted

10		FPA/N No:	2942287	
		Effective Date:	3/26/2024	
all st		Expiration Date:	3/26/2027	
lication/Notific	cation	Shut Down Zone:	660 ; .	
Decision		EARR Tax Credit:	■ Eligible	☐ Non-eligible
		Reference:	Ghost Town S	Sorts
			30-104392; 10	6,17-10-2E; 3-9-2E
Operations shall r	not begin before t	he effective date.		
This Forest Pract	ices Application is	s subject to the cond	litions listed bel	ow.
This Forest Pract	ices Application is	s disapproved for the	e reasons listed	l below.
Applicant has with	ndrawn the Fores	t Practices Application	on/Notification	(FPA/N).
All forest practice	s obligations are	met.		
				n Multi-Year Request
☐ Class IVG	☐ Class IVS	☐ 4 years	☐ 5 years	

Issued By: _Jon	Byerly	Region: Pacific Cascade Region	
Title: Forest Pra	ctices Forester	Date: 3/26/2024	
Copies to:	■ Landowner, Timb	nber Owner, and Operator	
Issued in person:	■ LO ■TO ■ OP	By: MMM Date: 3/24/2024	
2023 January – FPA/N	N Notice of Decision	Page 1 of 2	

Appeal Information

You have thirty (30) days to *file* (i.e., *actually deliver*) an appeal in writing of this Decision and any related State Environmental Policy Act (SEPA) determinations to the Pollution Control Hearings Board, the Attorney General's Office, and the Department of Natural Resources' region office. See <u>RCW 76.09.205</u>. The appeal period starts when the applicant receives this decision, which usually happens electronically on the date indicated below.

You must file your appeal at all three addresses below:

Pollution Control Hearings Board	Office of the Attorney General Natural Resources Division	Department Of Natural Resources Pacific Cascade Region Physical Address 601 Bond Rd Castle Rock WA 98611		
Physical Address 1111 Israel Road, SW Suite 301 Tumwater, WA 98501	Physical Address 1125 Washington Street, SE Olympia, WA 98504			
Mailing address Post Office Box 40903 Olympia, WA 98504-0903	Mailing Address Post Office Box 40100 Olympia, WA 98504-0100	Mailing Address Post Office Box 280 Castle Rock, WA 98611-0280		

Information regarding the Pollution Control Hearings Board can be found at: https://eluho.wa.gov

Other Applicable Laws

Operating as described in this application/notification does not ensure compliance with the Endangered Species Act, or other federal, state, or local laws.

Transfer of Forest Practices Application/Notification (WAC 222-20-010)

Use the "Notice of Transfer of Approved Forest Practices Application/Notification" form. This form is available at region offices and on the Forest Practices website https://www.dnr.wa.gov/programs-and-services/forest-practices/review-applications-fpars/forest-practices-forms-and. Notify DNR of new Operators within 48 hours.

Continuing Forestland Obligations (RCW 76.09.060, RCW 76.09.070, RCW 76.09.390, and WAC 222-20-055)

Obligations include reforestation, road maintenance and abandonment plans, conversions of forestland to non-forestry use and/or harvest strategies on perennial non-fish habitat (Type Np) waters in Eastern Washington.

Before the sale or transfer of land or perpetual timber rights subject to continuing forest and obligations, the seller must notify the buyer of such an obligation on a form titled "Notice of Continuing Forest Land Obligation". The seller and buyer must both sign the "Notice of Continuing Forest Land Obligation" form and send it to the DNR Region Office for retention. This form is available at DNR region offices.

If the seller fails to notify the buyer about the continuing forestland obligation, the seller must pay the buyer's costs related to continuing forestland obligations, including all legal costs and reasonable attorneys' fees incurred by the buyer in enforcing the continuing forestland obligation against the seller.

Failure by the seller to send the required notice to DNR at the time of sale will be prima facie evidence in an action by the buyer against the seller for costs related to the continuing forestland obligation prior to sale.

DNR Declaration of Mailing

I **Tonya Johnston** caused the Notice of Decision for FPA/N No. **2942287** to be placed in the United States mail at Castle Rock, WA, postage paid. I declare under penalty of perjury of the laws of the State of Washington, that the foregoing is true and correct.

3/26/2024	Castle Rock, WA	a March
(Date)	(City & State where signed)	(Signature)