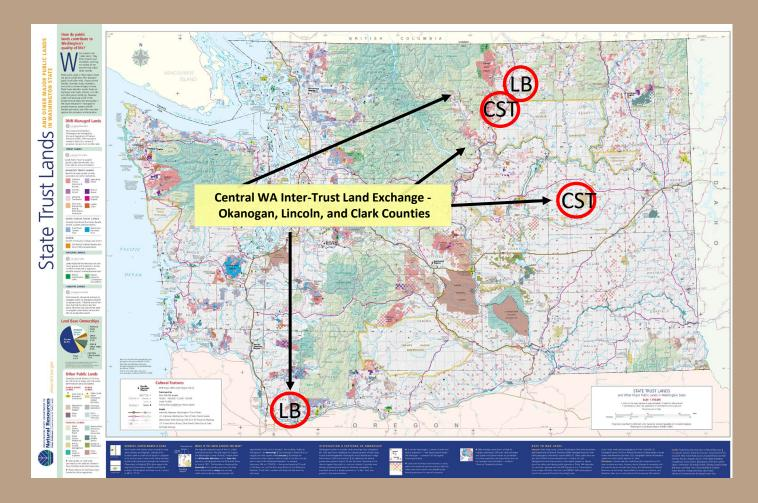
Central Washington Land Bank Exchange

Common School Trust and Land Bank properties



Central Washington Land Bank Exchange #86-106106 Board of Natural Resources April 2, 2024

CENTRAL WA EXCHANGE PUBLIC LANDS MAP





Central Washington Land Bank Exchange #86-106106 Board of Natural Resources April 2, 2024

What is the Land Bank?

- A tool for maintaining the trust land base.
- Ensures replacement of state lands sold at auction or otherwise.
- The "Land Bank" is a holding area for properties waiting to become trust land and former trust land waiting to be sold.
- Keeps the trust land base whole financially.

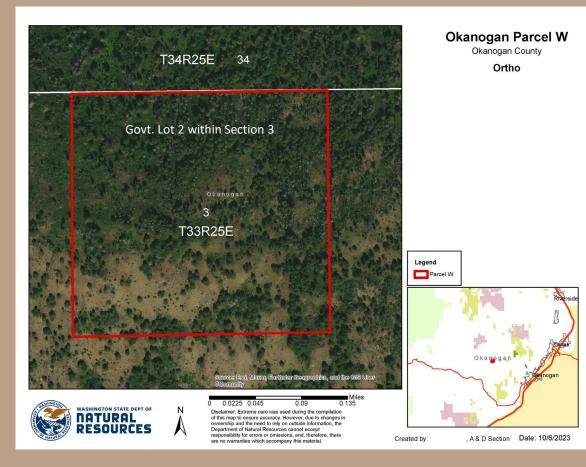


CENTRAL WA EXCHANGE Why do this exchange?

- 1. Dispose of State trust lands that are under performing for the beneficiaries.
- 2. Coordinate a direct transfer to a current DNR tenant who lives in a tenant owned home.
- 3. Facilitate a potential public auction.
- Position valuable Land Bank property into trust status to generate revenue for the Common School trust.



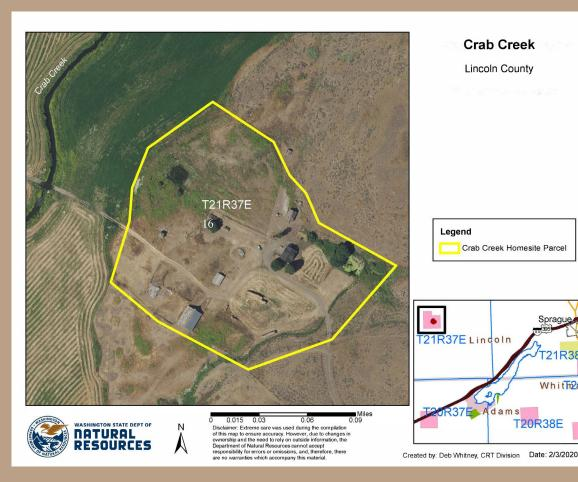
Parcel W



- Proposed Common School Trust to Land Bank
- 40.95 acres in rural Okanogan county
- Steep, mountainous terrain
- No water, access or income potential
- Contemplate a future public auction



CENTRAL WA EXCHANGE Crab Creek Parcel



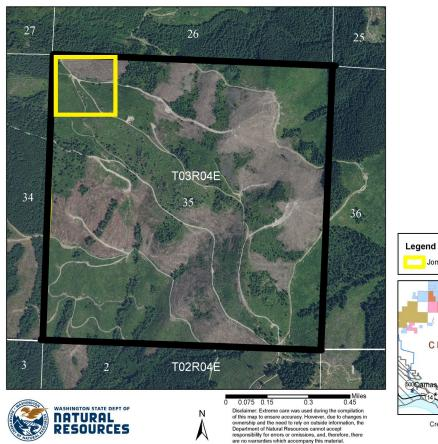
- **Common School Trust** • property to Land Bank
- 9.75 acres in Lincoln county ٠
- Homesite buildings owned • by current DNR tenant
- **Re-designation as Land** • Bank can facilitate a direct transfer to tenant who owns the home improvements
- Survey, lot segregation, • appraisal complete.




21R38

Whit ma

CENTRAL WA EXCHANGE Jones Creek





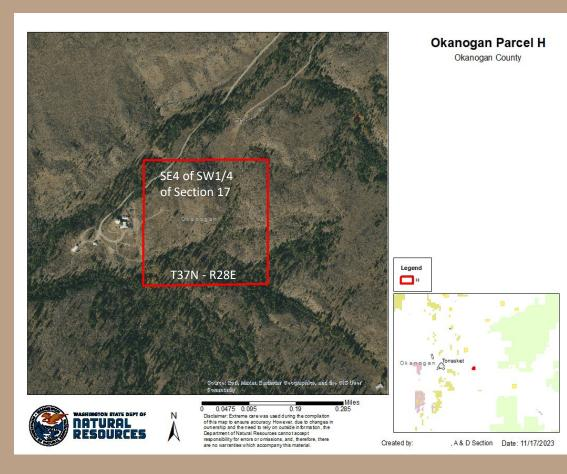
Jones Creek

Created by: Deb Whitney, CRT Division Date: 7/31/2018

- Land Bank property to Common School Trust
- Using 40.34 acres of a 641-acre parcel
- Significant income producing opportunities through timber
- Will replace the trust lands; should provide future trust revenue for the Common School Trust beneficiary



CENTRAL WA EXCHANGE Parcel H



- Land Bank to Common School Trust
- 40 acres in Okanogan county
- Grazing lease on property
- No Legal access
- Was formerly Common School Trust, and would become Common School again



Valuation

PARCEL	LAND BANK	ACRES	VALUE
PARCEL W	Into LB	40.95	\$24,600
CRAB CREEK	Into LB	9.75	\$70,000
JONES CREEK	Out of LB	(40.34)	(\$64,600)
PARCEL H	Out of LB	(40.00)	(\$30,000)
Summary Exchange Changes to LB		29.64 more acres to the Common School Trust	\$94,600 equivalent valued exchange



Public hearing

 Was held on Friday, February 2nd, 2024, at 5:30pm at the East County Fire & Rescue Station #91 in Camas, WA.

No public testimony was received.



Questions ?

Resolution #1633



