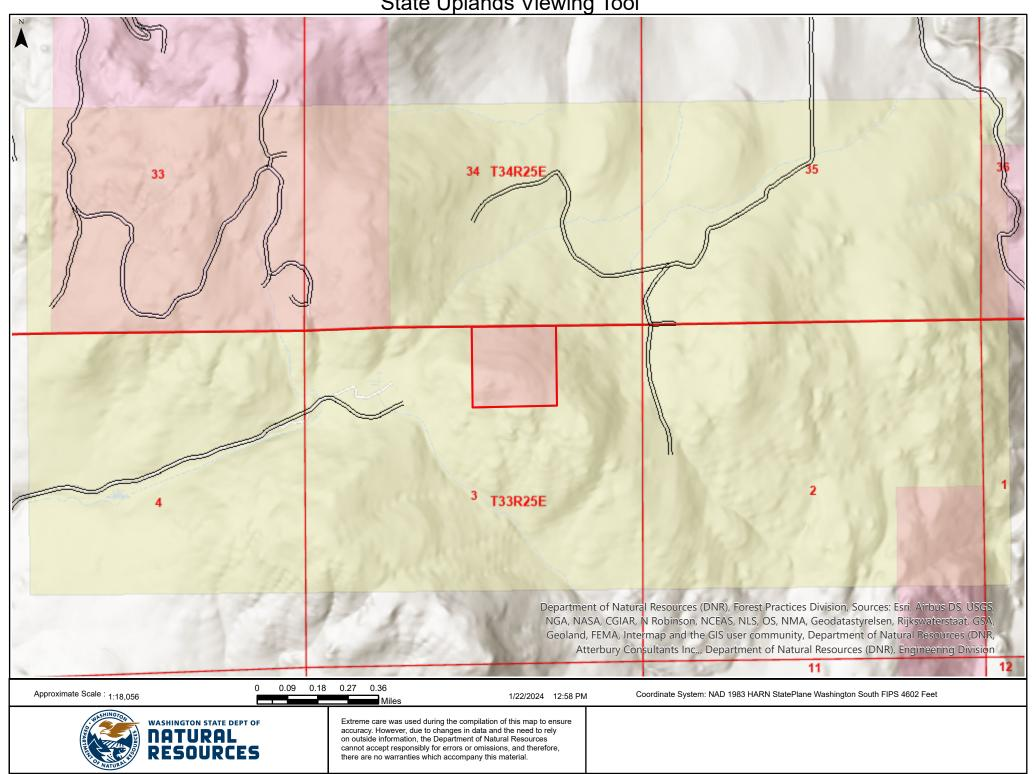
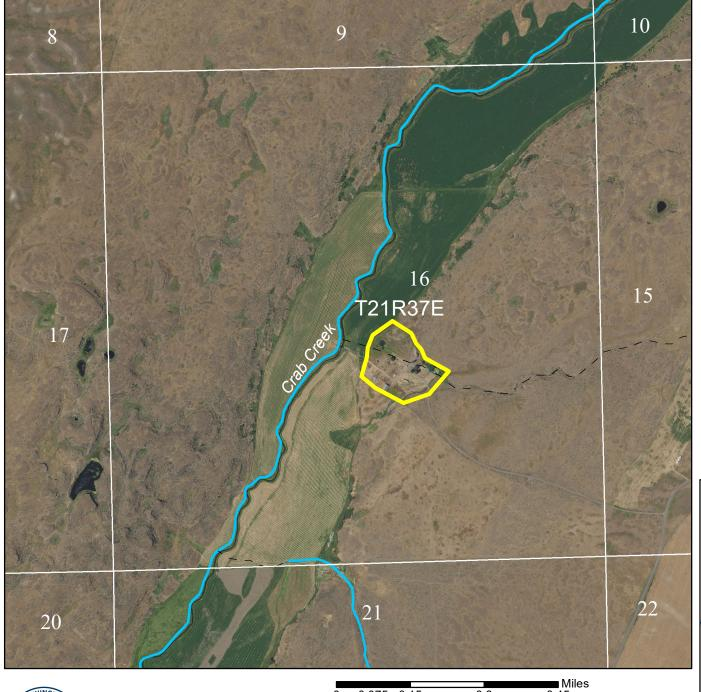
State Uplands Viewing Tool



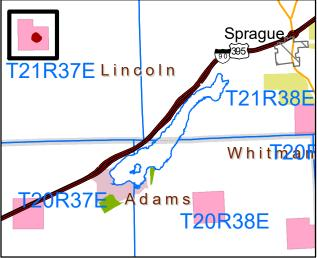


Crab Creek Homesite

Lincoln County

2017 Ortho - Section

Legend Crab Creek Homesite Parcel





N

0 0.075 0.15 0.3 0.45

Disclaimer: Extreme care was used during the compilation of this map to ensure accuracy. However, due to changes in ownership and the need to rely on outside information, the Department of Natural Resources cannot accept responsibility for errors or omissions, and, therefore, there are no warranties which accompany this material.

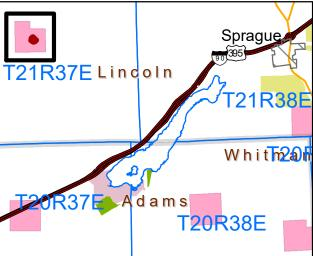


Crab Creek Homesite

Lincoln County

2017 Ortho - Close up

Legend Crab Creek Homesite Parcel





WASHINGTON STATE DEPT OF

N

0 0.015 0.03 0.06 0.09

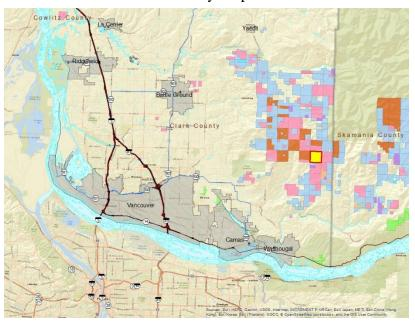
Disclaimer: Extreme care was used during the compilation of this map to ensure accuracy. However, due to changes in ownership and the need to rely on outside information, the Department of Natural Resources cannot accept responsibility for errors or omissions, and, therefore, there are no warranties which accompany this material.

Created by: Deb Whitney, CRT Division Date: 2/3/2020

STATE OF WASHINGTON DEPARTMENT OF NATURAL RESOURCES BOARD OF NATURAL RESOURCES

JONES CREEK PURCHASE

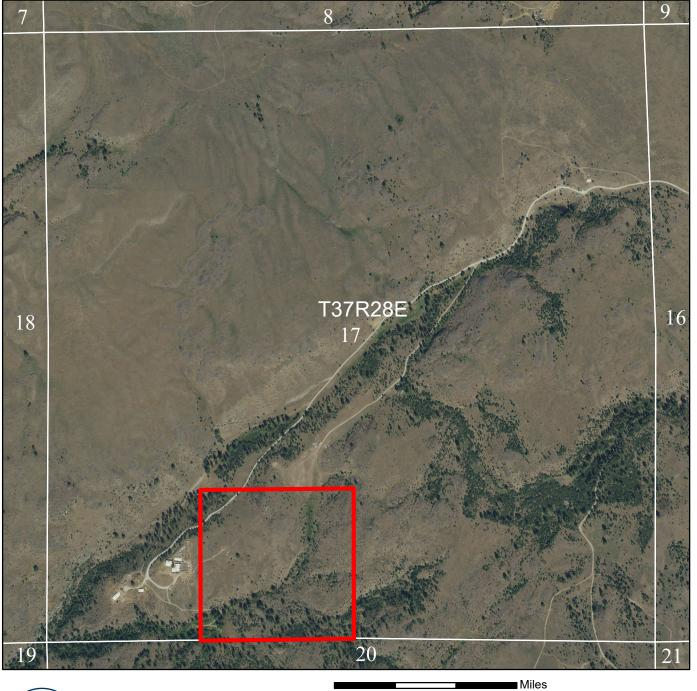
Vicinity Map



Parcel Map



Within Section 35, Township 3 North, Range 4 East, W.M., Clark County

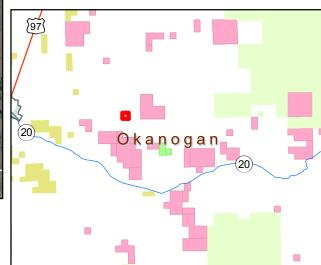


Okanogan Auction 2019

Okanogan County

Ortho







N N 0 0.05 0.1 0.2 0.3

Disclaimer: Extreme care was used during the compilation of this map to ensure accuracy. However, due to changes in ownership and the need to rely on outside information, the Department of Natural Resources cannot accept responsibility for errors or omissions, and, therefore, there are no warranties which accompany this material.