

### Western WA Sustainable Harvest Calculation

For Forested State Trust Lands in Western Washington



Washington State Department of Natural Resources
November 2021

### Webinar Instructions

- This Webinar is being <u>recorded</u>
- Providing comments
- Questions and Answers
- Public Record



### Agenda

- Background on WA State Trust Lands
- Two concurrent calculations
- Environmental review steps
- What is scoping?
- SHC proposal information
- Providing comments



# Background





### Washington State Trust Lands

DNR is the Trust Manager of ~2.9 million acres of State Trust Lands in Washington

~2.1 million forested acres



### Forested Trust Lands for Each Calculation





### Forested Trust Lands by Trust and Proposal Area

	Major Trusts*	Western WA	Eastern WA	Beneficiary use
Federally Granted	Common School Trust	526,000	554,000	Construction of public K-12 Schools
	Capital Building Trust	88,000	12,000	Construction of state government office buildings
	University Trust	43,000	15,000	Construction at University of Washington
	Scientific School Trust	54,000	12,000	Construction at Washington State University
	Charitable, Educational, Penal and Reformatory Institutions (CEP&RI) Trust	29,000	12,000	Establishment and maintenance of institutions managed by Department of Social and Health Services and Department of Corrections
	Agricultural School Trust	26,000	27,000	Construction at Washington State University
	Normal School Trust	34,000	22,000	Construction at Eastern Washington University, Central Washington University, Western Washington University, and The Evergreen State College
State Forest	State Forest Transfer Lands	493,000	20,000	Acquired by 21 counties in the 1920s & 1930s through tax foreclosures. Transferred to the state and placed in trust status. Trust revenue goes to the county in which the land is located.
	State Forest Purchase Lands			Purchased by the state, or acquired as a gift. Trust revenue goes to the county in which the land is located.

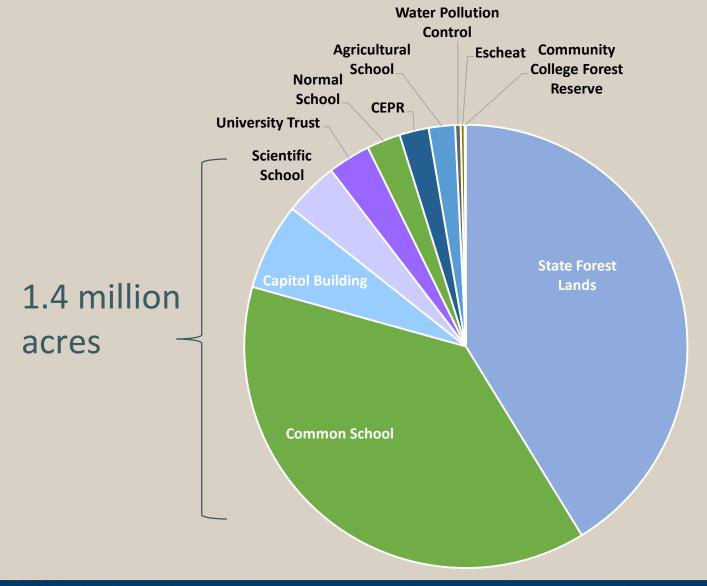
\*Excludes – Community College Forest Reserve, Escheat, and Water Pollution Control Board trust acreage

<100

76,000



### Western WA Forested Trust Lands by Trust





### Trust Responsibilities

As manager of state trust lands, DNR has legal fiduciary responsibilities to:

- Generate revenue and other benefits for each trust, in perpetuity
- Preserve the corpus of the trust
- Exercise reasonable care and skill
- Act prudently to reduce the risk of loss for the trusts
- Maintain undivided loyalty to beneficiaries
- Act impartially with respect to current and future beneficiaries





# Board Policies and Other Applicable Laws

### **Policy for Sustainable Forests**

(Multiple state and federal laws)

- Economic Performance
- Forest Ecosystem Health and Productivity
  - Social and Cultural Benefits
    - Implementation

### **Multiple Use Concept**

(Multiples Uses - RCW 79.10.120)

#### **Sustainable Harvest Level**

(Sustainable Harvest - RCW 79.10.300-340)

#### **Habitat Conservation Plan**

**Endangered Species Act** 

(16 U.S.C. 1531 et seq.)



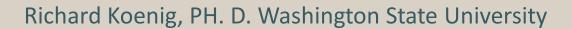
### **Board of Natural Resources**



The Honorable Hilary Franz, Commissioner of Public Lands

Dan Brown, Ph.D., University of Washington

Jim Cahill, Office of the Governor



The Honorable Bill Peach, Clallam County Commissioner

The Honorable Chris Reykdal, Superintendent of Public Instruction







www.dnr.wa.gov/bnr



# Two Calculations

Western Washington



**Eastern Washington** 



### Two Separate Proposals for Two Separate Calculations





### Western Washington





### DNR's Sustainable Harvest Calculation Webpage





Recorded webinars



Links for submitting comments



DNR contact information

www.dnr.wa.gov/shc







### **Environmental Review Steps**

**Determination of Significance** 



**Conduct scoping** 

Comment Period October 25th – December 9th



Issue a draft EIS for review and public comment



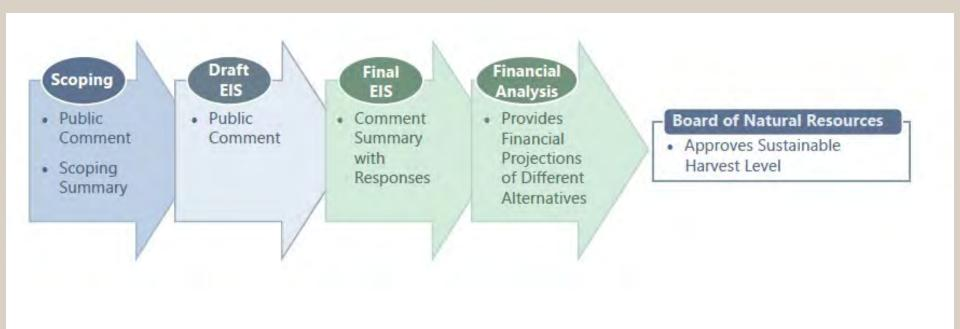








### Other Sustainable Harvest Calculation Steps







# Western Washington Sustainable Harvest Calculation Scoping

# Seek public input to help DNR:

- Narrow the focus of the EIS to significant environmental issues
- Eliminate issues that would have insignificant impacts, or that are not directly related to the proposal



# Western Washington Sustainable Harvest Calculation Scoping

# Seek public input to help DNR:

- Identify alternatives to be analyzed in the EIS
- Identify mitigation measures that address potential environmental impacts of the proposal



#### DETERMINATION OF SIGNIFICANCE AND REQUEST FOR COMMENTS ON SCOPE OF EIS

**Description of proposal:** The proposal is to establish a sustainable harvest level for the 2025 to 2034 fiscal year planning decade for forested state trust land in western Washington.

Proponent: Washington Department of Natural Resources (DNR)

Location of proposal: All forested state trust lands located west of the Cascade Crest in Washington State (refer to attached map).

Lead agency: DNR

**Determination:** Environmental Impact Statement (EIS) required. The lead agency has determined this proposal potentially will have a significant adverse impact on the environment. An EIS is required under Revised Code of Washington (RCW) 43.21C.030(2)(c) and will be prepared.

Deadline for comments: December 9, 2021 by 5:00 pm

#### Scoping notice invites comments:

- · Narrow the focus of the EIS to significant environmental issues;
- Eliminate issues that would have insignificant impacts, or that are not directly related to the proposal;
- · Identify alternatives to be analyzed in the EIS; and
- Identify mitigation measures that address potential environmental impacts of the proposal.



DETERMINATION OF SIGNIFICANCE AND REQUEST FOR COMMENTS ON SCOPE OF EIS

**Description of proposal:** The proposal is to establish a sustainable harvest level for the 2025 to 2034 fiscal year planning decade for forested state trust land in western Washington.

Proponent: Washington Department of Natural Resources (DNR)

Location of proposal: All forested state trust lands located west of the Cascade Crest in Washington State (refer to attached map).

Lead agency: DNR

**Determination:** Environmental Impact Statement (EIS) required. The lead agency has determined this proposal potentially will have a significant adverse impact on the environment. An EIS is required under Revised Code of Washington (RCW) 43.21C.030(2)(c) and will be prepared.

Deadline for comments: December 9, 2021 by 5:00 pm

#### Scoping notice invites comments:

- · Narrow the focus of the EIS to significant environmental issues;
- · Eliminate issues that would have insignificant impacts, or that are not directly related to the proposal;
- · Identify alternatives to be analyzed in the EIS; and
- Identify mitigation measures that address potential environmental impacts of the proposal.



DETERMINATION OF SIGNIFICANCE AND REQUEST FOR COMMENTS ON SCOPE OF EIS

**Description of proposal:** The proposal is to establish a sustainable harvest level for the 2025 to 2034 fiscal year planning decade for forested state trust land in western Washington.

Proponent: Washington Department of Natural Resources (DNR)

Location of proposal: All forested state trust lands located west of the Cascade Crest in Washington State (refer to attached map).

Lead agency: DNR

**Determination:** Environmental Impact Statement (EIS) required. The lead agency has determined this proposal potentially will have a significant adverse impact on the environment. An EIS is required under Revised Code of Washington (RCW) 43.21C.030(2)(c) and will be prepared.

Deadline for comments: December 9, 2021 by 5:00 pm

#### Scoping notice invites comments:

- · Narrow the focus of the EIS to significant environmental issues;
- · Eliminate issues that would have insignificant impacts, or that are not directly related to the proposal;
- · Identify alternatives to be analyzed in the EIS; and
- Identify mitigation measures that address potential environmental impacts of the proposal.



### DETERMINATION OF SIGNIFICANCE AND REQUEST FOR COMMENTS ON SCOPE OF EIS

**Description of proposal:** The proposal is to establish a sustainable harvest level for the 2025 to 2034 fiscal year planning decade for forested state trust land in western Washington.

Proponent: Washington Department of Natural Resources (DNR)

Location of proposal: All forested state trust lands located west of the Cascade Crest in Washington State (refer to attached map).

Lead agency: DNR

**Determination:** Environmental Impact Statement (EIS) required. The lead agency has determined this proposal potentially will have a significant adverse impact on the environment. An EIS is required under Revised Code of Washington (RCW) 43.21C.030(2)(c) and will be prepared.

Deadline for comments: December 9, 2021 by 5:00 pm

#### Scoping notice invites comments:

- · Narrow the focus of the EIS to significant environmental issues;
- Eliminate issues that would have insignificant impacts, or that are not directly related to the proposal;
- Identify alternatives to be analyzed in the EIS; and
- Identify mitigation measures that address potential environmental impacts of the proposal.



In the EIS, DNR will analyze the No Action Alternative and reasonable action alternatives (to be identified as a result of scoping). Alternatives to be considered in the EIS must meet the following parameters:

- DNR's trust mandate
- · Applicable forest practices rules (Title 222 WAC)
- · All other applicable state and federal regulations
- All current DNR policies, including the objectives of the State Trust Lands Habitat Conservation Plan
- · Proposed purpose and need statement (attached to this notice)

#### You may submit these comments via one of the following methods:

- USPS mail: Department of Natural Resources, SEPA Center, P.O. Box 47015, Olympia, WA 98504-7015
- Online comment via survey monkey: <a href="https://www.surveymonkey.com/r/WWSHC-25to34">https://www.surveymonkey.com/r/WWSHC-25to34</a>

#### **Background Information:**

In Washington, DNR manages approximately 5.6 million acres of state trust lands. State trust lands are lands held in trust for specific trust beneficiaries, such as public schools and universities. The term "state trust lands" refers to both State lands and State forest lands:

- State lands (RCW 79.02.010(14)) are lands granted to the state by the federal government at statehood.
   State lands are also referred to as Federal Grant Lands.
- State forest lands (RCW 79.02.010(13)) are lands acquired by Washington State from the counties.
   There are two types: State Forest Purchase Lands, which are lands purchased or acquired by the state as a gift, and State Forest Transfer Lands, which are lands transferred to the state from the counties.

As a trust lands manager, DNR's responsibility is to manage these lands consistent with fiduciary principles, which include producing a perpetual supply of revenue for specific trust beneficiaries. On forested state trust lands, revenue is produced primarily through the harvesting of trees.



# Proposal



# Western Washington Sustainable Harvest Calculation Proposal

The proposal is to establish a sustainable harvest level for the 2025 to 2034 planning decade for forested state trust lands in western Washington.





# Western WA Sustainable Harvest Calculation Scoping Proposal: Purpose


The purpose of the proposal is to recalculate a sustainable harvest level consistent with DNR policies, including the Policy for the Sustainable Forests, the 1997 HCP, and applicable local, state, and federal laws.





# Western WA Sustainable Harvest Calculation Proposal: Need

DNR needs to calculate a new sustainable harvest level and determine the best course of action regarding arrearage, if one exists, consistent with state law and DNR policy.




# Western WA Sustainable Harvest Calculation Proposal: Objective 1

Incorporate new information into an updated forest estate model to calculate the sustainable harvest level that will inform the Board of Natural Resources when setting the decadal harvest level.



## Western WA Sustainable Harvest Calculation Proposal: Objective 2

Consider climate change as part of the affected environment, analyze climate change impacts and benefits of the alternatives, and identify possible mitigation measures that will reduce or eliminate any identified adverse environmental climate change impacts of the proposal.



# Western WA Sustainable Harvest Calculation Proposal: Objective 3

Ensure alternatives analyzed are reasonable, feasible, and consistent with DNR's trust management obligations, existing DNR policies, and applicable local, state, and federal laws.



### **Environmental Review Steps**

**Determination of Significance** 



**Conduct scoping** 

Comment Period October 25th – December 9th



Issue a draft EIS for review and public comment













# Sustainable Harvest Calculation Scoping: Providing Comments

#### **Description of the proposal**

- Is the proposal clearly described?
  - If not, why not?




- Is the need and purpose statement clearly described?
  - If not, why not? What needs to be added/deleted?

# Sustainable Harvest Calculation Scoping: Providing Comments

#### **Additional Information**

- Alternatives to be considered that meet the purpose and need of the proposal
- Identification of additional environmental information, to support comments, such as peer reviewed studies or reports



# Sustainable Harvest Calculation Scoping: Providing Comments

#### **Environmental Impacts**

 Specific mitigation measures that DNR should consider to avoid or minimize impacts

#### Elements to be included in the EIS

- Identify elements of the environment that may be significantly impacted by the proposal and should be considered for analysis in the EIS
- WAC 197-11-444

#### **Environmental Justice Considerations**

Overburdened communities and vulnerable populations



# Sustainable Harvest Calculation Submitting Scoping Comments

Comment Deadline:
 December 9, 2021 at 5:00 pm



Online Comment Form:

https://www.surveymonkey.com/r/WWSHC-25to34

USPS:

SEPA Center P.O. Box 47015 Olympia, WA 98504-7015



### DNR's Sustainable Harvest Calculation Webpage





Recorded webinars



Links for submitting comments



DNR contact information

www.dnr.wa.gov/shc



