



Expires: April 30, 2024

Olympic Region - Firewood Cutting Permit

A Discover Pass is required to access DNR recreation lands. For information on how to purchase the pass, visit <u>www.discoverpass.wa.gov</u> or call 1-866-320-9933. Find out where you'll need a Discover Pass on DNR-managed state trust lands at www.dnr.wa.gov/recreation.

Permit must be in vehicle window and available upon request

Olympic Region Firewood hotline: 360-374-2886 Firewood Information: <u>http://www.dnr.wa.gov/htdocs/olympic/firewood_permits/index.html</u>

Do not cut any standing trees, snags, or blow-down timber marked with blue paint.

Only cut within the boundaries of the unit(s) outlined on the map, and only within 100 feet from truck roads. Units available for firewood cutting are marked on the map with //// in the interior of the unit.

Firewood is for personal use only

- 1) Limit of 6 cords per family with this permit.
- 2) Cut only wood that is dead and on the ground.
- 3) Cedar scraps may be taken as long as they are no larger than 1 cubic foot in size.
- 4) Firewood cutting will be allowed during the closed season if the following conditions are met:
 - No cutting is allowed on fire precaution level 2 or above. Call 1-800-527-3305 for this information.
 - All fire tool requirements must be met for power saws, including approved spark arresters, fire extinguishers, and shovel.
 - Smoking is not allowed in unit on a level 2 or above day, except in vehicles.

Obey all signs posted in the unit

- 5) Do not disturb ANY planted seedlings.
- 6) Motorized equipment and/or vehicles must stay on roads (do not drive on skid trails).
- 7) No removal or cutting of firewood is allowed more than 100 feet from truck roads.

Any false statement made in this application or violation of these terms is punishable as a Gross Misdemeanor. RCW 79.15.440

This permit may be voided by any State DNR Forester on demand. The firewood area will be closed if abuse or permit violations occur.

Please report any violations to DNR Olympic Region at 360-374-2800. Report Fires to DNR at 1-800-562-6010.

The following information must be provided to validate this permit

Name:

Address:

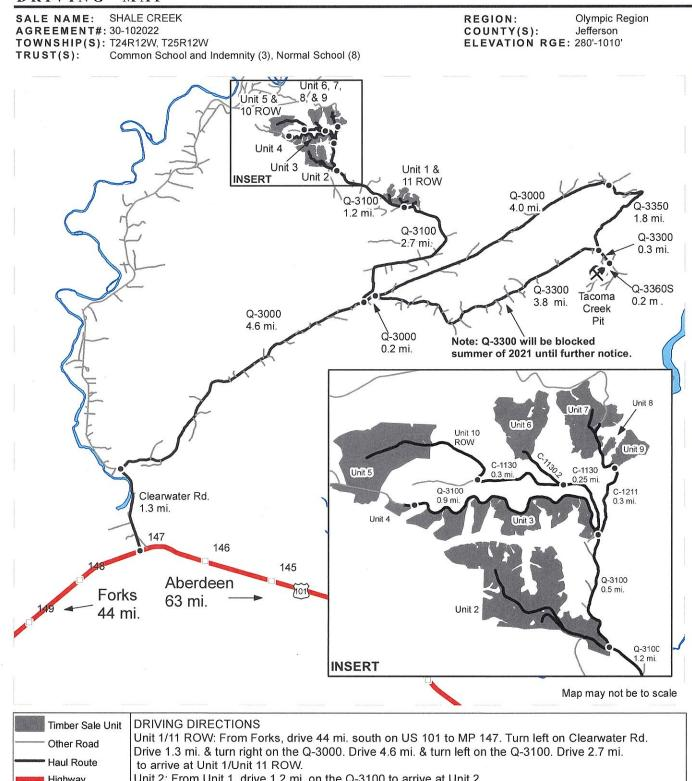
Discover Pass Number:____

Phone Number: ______ Vehicle Make/Model/Color: _____

Note: DNR may have burned slash piles after the close of fire season, so available firewood may be limited at some locations

DRIVING MAP

10



Unit 2: From Unit 1, drive 1.2 mi. on the Q-3100 to arrive at Unit 2. Highway Unit 3: From Unit 2, drive 0.5 mi. on the Q-3100 to arrive at Unit 3/ jct. of the C-1130/C-1211. **Milepost Markers** Unit 4: From Unit 3, drive 0.9 mi. on the Q-3100 to arrive at Unit 4. Distance Indicator Unit 5/10 ROW: From Unit 3, drive 0.55 mi. on the C-1130 to arrive at Unit 10 ROW. Unit 5 is walk in R only through Unit 10 ROW. Rock Pit Unit 6: From Unit 3, drive 0.25 mi. on the C-1130 to arrive at the C-1130.2. This spur accesses Unit 6. First 300' is drivable. The last 550' is walk-in only. Unit 7, 8, & 9: From Unit 3, drive 0.3 mi. on the C-1211 to arrive at Unit 9. Unit 8 is 450' past Unit 9. Unit 7 is 150' past Unit 8. Tacoma Creek Pit: From the Q-3000/Q-3100 jct., drive 4.2 mi. & turn right onto the Q-3350. Drive 1.8 mi. & turn left on the Q-3300. Drive 0.3 mi. & turn right onto the Q-3360S. Drive 0.2 mi. to arrive at the Pit.

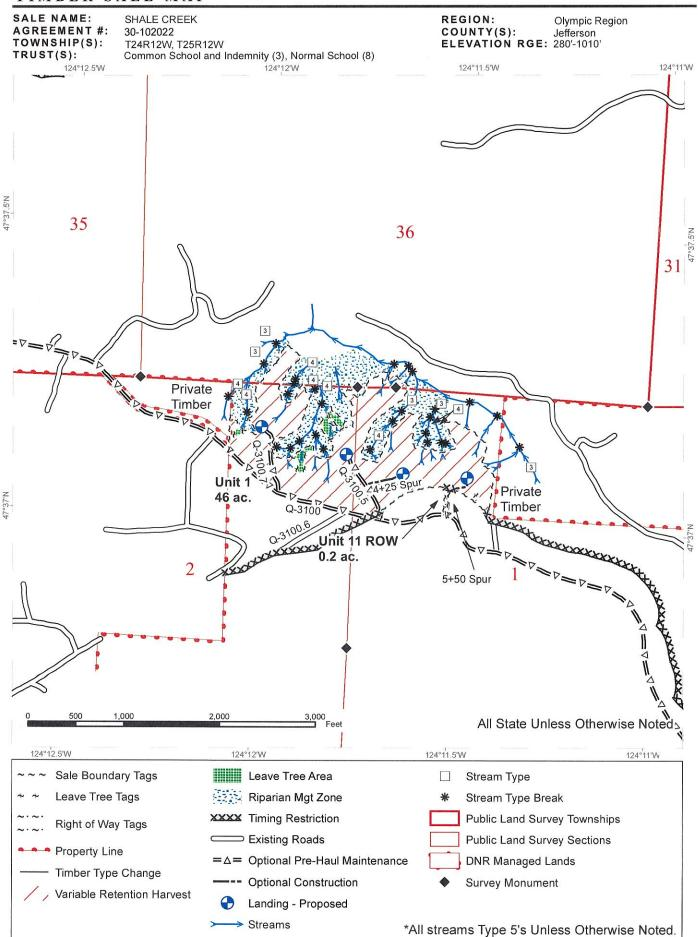
Modification Date: jpag490 6/29/2021

-

Ν

TIMBER SALE MAP

1.16

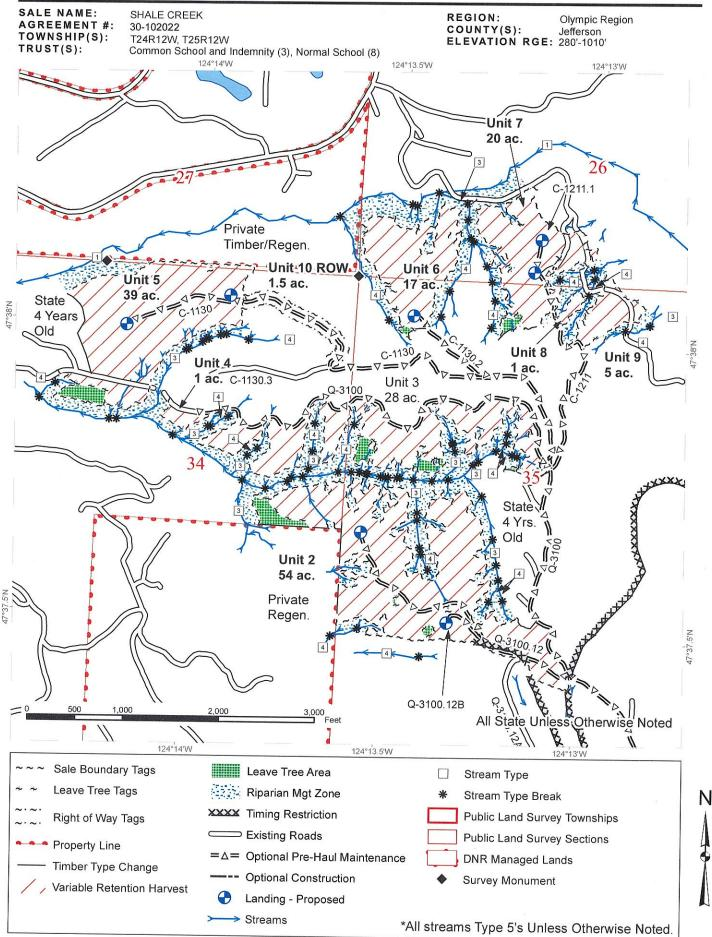


Prepared By: jpag490

Modification Date: jpag490 7/8/2021

N

TIMBER SALE MAP



Prepared By: jpag490

Modification Date: jpag490 7/8/2021